



Contents

2.	Need for the Proposed Scheme	
2.1	Introduction	
2.2	The Transport Need for the Proposed Scheme	2
2.2.1	The Regional Transport Need	2
2.2.2	The Local Transport Need	13
2.3	Policy Context	18
2.3.1	International Policy	18
2.3.2	European Union Law and Policy	19
2.3.3	National Policy	20
2.3.4	Regional Policy	38
2.3.5	Local Policy Context	47
2.4	The Benefits of the Proposed Scheme	56
2.5	References	61



2. Need for the Proposed Scheme

2.1 Introduction

This Chapter of the Environmental Impact Assessment Report (EIAR) outlines the need for the Ballymun / Finglas to City Centre Core Bus Corridor Scheme (hereafter referred to as the Proposed Scheme).

Sustainable transport infrastructure assists in creating more sustainable communities and healthier places to live and work while also stimulating our economic development and contributes to enhanced health and well-being when delivered effectively.

The key radial traffic routes into and out of Dublin City Centre are characterised by poor bus and cycle infrastructure in places. Effective and reliable bus priority depends on a combination of continuous bus lanes and signal control priority at pinch-points and junctions. Currently, bus lanes are available for approximately 49% of the Proposed Scheme route, with no signal control priority for buses. Cyclists must typically share space in bus lanes or general traffic lanes with only 60% of the route providing segregated cycle tracks. Furthermore, there are key sections of the current bus lanes that are not operational on a 24-hour basis in addition to being shared with both formal and informal parking facilities and cyclists which compromises the reliability and effectiveness of the bus services in these areas.

Private car dependence has resulted in significant congestion that has impacted on quality of life, the urban environment, and road safety. The population of the Greater Dublin Area (GDA) is projected to rise by 25% by 2040 (Project Ireland 2040 - National Planning Framework (Government of Ireland 2018a)), reaching almost 1.5 million. This growth in population will increase demand for travel necessitating improved sustainable transport options to facilitate this growth.

Without intervention, traffic congestion will lead to longer and less reliable bus journeys throughout the region and will affect the quality of people's lives. The Proposed Scheme is needed in order to enable and deliver efficient, safe, and integrated sustainable transport movement along the corridor through the provision of enhanced walking, cycling and bus infrastructure on this key corridor in the Dublin region. The objectives of the Proposed Scheme are to:

- Enhance the capacity and potential of the public transport system by improving bus speeds, reliability and punctuality through the provision of bus lanes and other measures to provide priority to bus movements over general traffic movements;
- Enhance the potential for cycling by providing safe infrastructure for cycling, segregated from general traffic wherever practicable;
- Support the delivery of an efficient, low carbon and climate resilient public transport service, which supports the achievement of Ireland's emission reduction targets;
- Enable compact growth, regeneration opportunities and more effective use of land in Dublin, for present and future generations, through the provision of safe and efficient sustainable transport networks;
- Improve accessibility to jobs, education and other social and economic opportunities through the
 provision of improved sustainable connectivity and integration with other public transport services;
 and
- Ensure that the public realm is carefully considered in the design and development of transport infrastructure and seek to enhance key urban focal points where appropriate and feasible.

The objectives outlined above relating to enhancing capacity of the public transport system and enhancing safe infrastructure for cycling are underpinned by the central concept and design philosophy of 'People Movement'. People Movement is the concept of the optimisation of roadway space and / or the prioritisation of the movement of people over the movement of vehicles along the route and through the junctions along the Proposed Scheme. The aim is to reduce journey times for modes of transport with higher person carrying capacity (bus, walking and cycling), which in turn provides significant efficiencies and benefits to users of the transport network and the environment.



The need for the Proposed Scheme is to respond to current deficiencies in the transport system at a Regional and Local level, as set out in Section 2.2.

The delivery of the Proposed Scheme is supported by International, European Union (EU), National, Regional and Local strategies, policies, and plans. The key policy and planning documents are described in Section 2.3, including the manner in which the need for the Proposed Scheme is supported by the relevant policies and objectives.

Finally, Section 2.4 describes the benefits that will accrue from the provision of the Proposed Scheme.

Investments in high quality public transport infrastructure and systems have been proven to result in significant modal shift. Indeed, the National Transport Authority's (NTA's) Canal Cordon Report 2019 (NTA 2019a) outlined that in 2019 (prior to COVID-19 restrictions) travel by sustainable modes accounted for 72% of all trips into Dublin City, compared to 59% in 2010. This positive improvement in sustainable mode uptake was facilitated by investment in walking, cycling and bus infrastructure, Luas Cross City and the re-opening of the Phoenix Park Tunnel in addition to investments in systems such as the Leap Card and Real Time Passenger Information.

The COVID-19 pandemic brought about a short-term change in travel patterns in the GDA (which led, for example, to fewer people using public transport and more people working from home). Travel demand and patterns of travel have now started to return to pre-pandemic levels and are anticipated to grow in line with population growth. The impacts on travel demand and patterns of travel are still dependent on the quality of the transport system, in particular, the reliability of a bus service that is not constrained by general traffic congestion.

2.2 The Transport Need for the Proposed Scheme

Addressing the challenges, as outlined in Section 2.1, and the resulting need to develop an integrated sustainable transport system for the GDA, formed part of the assessment process leading to the preparation and subsequent adoption of the Transport Strategy for the Greater Dublin Area 2016 – 2035 (hereafter referred to as the GDA Transport Strategy) (NTA 2016a). The need for the Proposed Scheme to respond to current deficiencies in our transport system in the context of the wider GDA transport needs is presented in this Section of the EIAR. The reasonable alternatives considered as part of this process are addressed in Chapter 3 (Consideration of Reasonable Alternatives).

2.2.1 The Regional Transport Need

2.2.1.1 Context

An appraisal of the existing transport system in the GDA was undertaken to inform the GDA Transport Strategy in terms of current deficiencies and needs into the future. The following trends which contribute to a mismatch between transport service provision and demand were identified (NTA 2016a):

- 'Frequently uncompetitive bus and rail journey times compared to the car;
- Improved but still overly complex bus network;
- Public transport fare structure is overly complex;
- Perception of poor value for money on public transport;
- Frequent disruptions to rail services;
- Improved but insufficient integration between modes and service providers;
- Insufficient provision of passenger facilities, such as shelters and waiting areas;
- Inadequate level of passenger information;
- Major delays in the provision of new infrastructure;
- Congestion on the strategic road network;
- Severe local congestion in certain locations;
- Substandard and in places dangerous cycling environment; and
- Substandard provision for pedestrians, particularly in central areas'.



A Strategic Environmental Assessment (SEA) was undertaken on the GDA Transport Strategy (NTA 2016b). A number of alternative strategies were determined and assessed, taking into account the objectives and the geographical scope of the strategy. The provisions of the GDA Transport Strategy (including bus-based transport modes), were evaluated for potential significant effects, and measures were integrated into the GDA Transport Strategy on foot of SEA recommendations in order to ensure that potential adverse effects were mitigated. In considering the alternative modes on a corridor basis, the environmental assessment undertaken considered that bus-based projects could contribute towards facilitating the achievement of Ireland's greenhouse gas emission targets in terms of reducing emissions per passenger per kilometre travelled.

In preparing the GDA Transport Strategy, a number of studies were undertaken by the NTA to assess the transport options within broad corridors and to examine a number of supporting transport policy measures. In these studies, transport demand and supply issues were examined, and the transport interventions required to meet future demand were derived. The recommendations from these studies have been taken on board in the formulation of the GDA Transport Strategy. The GDA Transport Strategy identified the need for higher capacity public transport provision such as light rail, Metro and heavy rail, complemented by a 'Core Bus Network'.

2.2.1.2 The Pedestrian Network

The GDA Transport Strategy (NTA 2016a) identified deficiencies in the existing pedestrian network, comprising of footpaths and pedestrianised areas catering for pedestrian movement throughout the GDA. Specifically, at many junctions across the GDA, pedestrian crossings are not provided, or are provided only on some arms. The amount of time given to pedestrians to cross, and the time they must wait to cross, also renders the walking experience sub-optimal. While these issues affect all parts of the GDA, they are particularly critical in Dublin City Centre where the number of pedestrians is highest.

In order to address this, the GDA Transport Strategy seeks to:

- 'Provide a safer, more comfortable and more convenient walking environment for those with mobility, visual and hearing impairments, and for those using buggies and prams;
- Develop, in collaboration with the local authorities, a strategic pedestrian network plan, encompassing the main urban centres of the region, which will identify the key pedestrian linkages in those areas;
- Enhance pedestrian movement along the strategic pedestrian routes by widening footpaths where appropriate, providing better surfacing and by removing unnecessary poles, signs, street cabinets, advertising and other street clutter;
- Support local authorities in the implementation of pedestrianisation schemes, particularly in central areas of high pedestrian footfall, such as shopping streets;
- Revise road junction layouts, where appropriate, to provide dedicated pedestrian crossings, reduce
 pedestrian crossing distances, provide more direct pedestrian routes, and reduce the speed of
 turning traffic;
- Reduce waiting time for pedestrians at crossings in Dublin City Centre and other urban centres;
- Liaise with local authorities to deliver pedestrian information and wayfinding signage in urban centres across the GDA;
- In conjunction with local authorities and An Garda Síochána, evaluate, and where appropriate seek the introduction of, lower speed limits on residential streets and in urban centres;
- Cooperate with other agencies in the enforcement of laws in relation to parking on footpaths;
- Support pedestrian permeability provision in new developments, and the maintenance, plus enhancement where appropriate, of such arrangements in existing developments; and
- Ensure that permeability and accessibility of public transport stops and stations for local communities is maintained and enhanced.

The need for the Proposed Scheme is supported by the GDA Transport Strategy in regard to improving the pedestrian environment along the Proposed Scheme, while taking cognisance of and supporting pedestrian and urban realm planning objectives locally.



2.2.1.3 The Cycle Network

The Greater Dublin Area Cycle Network Plan (hereafter referred to as the GDACNP) (NTA 2013) was adopted by the NTA in early 2014 following a period of consultation with the public and various stakeholders. The GDACNP forms the strategy for the implementation of a high quality, integrated cycle network as set out in the GDA Transport Strategy (NTA 2016a). This is further discussed in Section 2.3.4.5.

The predominant provision for cycling in the Dublin City Council (DCC) area, including the areas associated with the Proposed Scheme, is by means of either on-street cycle lanes (both advisory and mandatory) or bus lanes. Within the Fingal County Council (FCC) area, including the area associated with the Proposed Scheme, there are limited extents of cycling facilities, mainly consisting of non-segregated cycle tracks along the road or bus lanes. These facilities are generally of a low Quality of Service (QoS) in the city area mainly due to the lack of width for cyclists, lack of segregation, and the consequent discomfort caused by large volumes of vehicular traffic sharing the road space. The GDACNP found that typically the cycle lanes achieve a QoS score of C or D in the DCC area (QoS scores are assigned on a five-point scale from A+ to D). More information on the QoS cycling assessment criteria can be found in Chapter 6 (Traffic & Transport). It is however noted that, since the production of the GDACNP, several interventions have taken place, both permanent and temporary. In the case of the existing environment however, only 60% of the route is currently providing segregated cycle tracks.

The GDACNP proposes a network of cycle links throughout the GDA, categorised as follows:

- Primary Routes: Main cycle arteries that cross the urban area and carry most cycle traffic;
- Secondary Routes: Link between principal cycle routes and local zones;
- Feeder Routes: Cycle routes within local zones and / or connections from zones to the network levels above;
- Inter Urban Routes: Links the towns and city across rural areas and includes the elements of the National Cycle Network within the GDA; and
- **Green Route Network:** Cycle routes developed predominately for tourist, recreational and leisure purposes but may also carry elements of the utility cycle route network above. Many National Cycle Routes will be of this type.

An extract from the GDACNP is shown in Image 2.1, which highlights the Proposed Scheme in the context of the planned cycle network. There are three primary radial cycle routes and one primary orbital cycle route identified running along or parallel to the majority of the Proposed Scheme, including:

- Radial Cycle Route 3 along the Proposed Scheme corridor with branches 3A and 3B from Phibsborough northward to Ballymun and Finglas, respectively;
- Radial Cycle Route 5 along the River Liffey at the southern end of the Proposed Scheme;
- Radial Cycle Route 4 from the Navan Road across the Grangegorman campus of Technological University Dublin to Broadstone; and
- Primary Orbital Cycle Route N04 along R103 Collins Avenue.

There are three secondary orbital cycle routes identified running along or parallel to the Proposed Scheme, including:

- Primary Orbital Cycle Route N01 / Cross-City Route C8 at R101 North Circular Road;
- Primary Orbital Cycle Route N03 at R102 Griffith Avenue; and
- Primary Orbital Cycle Route N04 at R104 Santry Avenue.

In addition, the National Cycle Route N2 (Royal Canal Greenway) from Galway to Dublin will connect to the Proposed Scheme at the Royal Canal in Phibsborough, the N02 Cycle Route (River Tolka Greenway) will connect to the Proposed Scheme at R108 St. Mobhi Road and the River Santry Greenway will connect to the Proposed Scheme at Northwood.

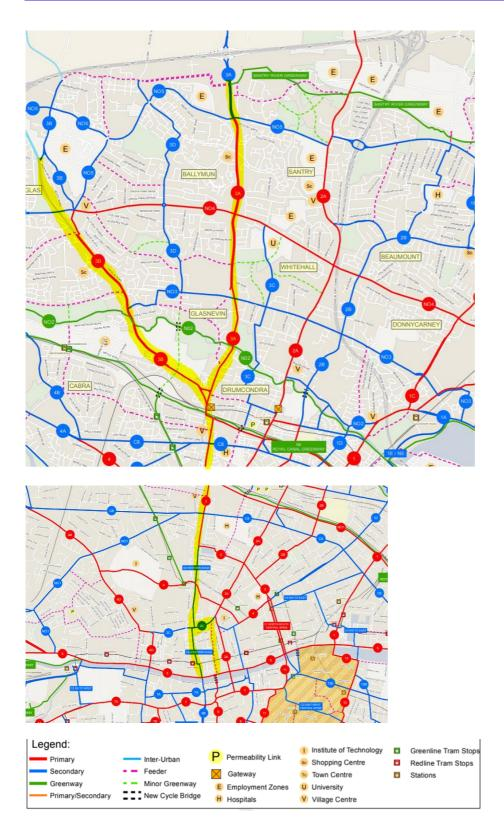


Image 2.1: Extract from GDA Cycle Network Plan (Proposed Scheme Highlighted in Yellow)

The Proposed Scheme, which is supported by the GDACNP for the area, is needed to address the significant deficiency in the very limited segregated cycling infrastructure currently available on this corridor.



2.2.1.4 The Bus Network

To inform the preparation of the GDA Transport Strategy (NTA 2016a), the NTA prepared the Core Bus Network Report (NTA 2015a) for the Dublin Metropolitan Area, which identified those routes upon which there will be a focus on high capacity, high frequency and reliable bus services, and where investment in bus infrastructure should be prioritised and concentrated. The Core Bus Network is defined as a set of primary orbital and radial bus corridors which operate between the larger settlement centres in the Dublin Metropolitan Area.

The development and implementation of priority infrastructure on the Core Bus Network is to ensure that delays are minimised, reliability is improved through peak and off-peak periods and mode shift from the private car is made more attractive.

The reason for focusing on the Core Bus Network is to maximise the return on future investment in bus infrastructure and to facilitate efficient operation of bus services, thereby improving the attractiveness of public transport for a large proportion of the population of the Dublin Metropolitan Area and beyond.

The Core Bus Network Report focused on the overall existing bus service network and identified locations where the bus network is operating sub-optimally. The network is dominated by a radial network to / from Dublin City Centre, supplemented by low frequency orbital and local bus routes serving larger destinations outside of the City Centre core.

The following methodology was employed to determine the need for the future core bus infrastructure network:

- 1) The existing bus network and bus infrastructure in the Dublin Metropolitan Area was analysed, including the identification, mapping and categorisation of the existing bus infrastructure. This analysis identified all roads that have dedicated road space for bus, and other bus priority infrastructure, such as bus gates, junction bus priority and bus-only through routes;
- 2) Journey time delays of the bus network in the Dublin Metropolitan Area were examined;
- 3) The frequency of bus services between stops during the peak period was examined to help identify where the highest volume of bus traffic is on the network;
- 4) A demand analysis, including a broad understanding of trip demand was undertaken; and
- 5) Using the above analysis, specific corridors where investment is to be prioritised in the network were identified and mapped.

Overall, at the time the Core Bus Network Report was prepared, there were approximately 213km (kilometres) of dedicated bus lanes in the GDA, of which 93km can be categorised as outbound and 120km can be categorised as inbound (City Centre or lower order centre as destination).

Bus lanes vary by quality, level of continuity, quality of treatment at junctions and operational times. Generally, all lanes are currently at least operational for their peak hours (i.e. morning peak for inbound and evening peak for outbound). Many are operational in both directions at both peak periods, some from 7am to 7pm and others on a 24-hour basis. Some corridors benefit from a high degree of continuity whereby bus lanes are present for long sections and are not truncated at all junctions. This occurs mostly in locations where a previous full lane of traffic or a pre-existing hard shoulder has been designated as a bus lane.

The GDA Transport Strategy concluded that this high-quality Core Bus Network would form an integral part of the improved public transport infrastructure measures for the Dublin Metropolitan Area. The final resulting Core Bus Network presented in the GDA Transport Strategy represents the most important bus routes within the Dublin Metropolitan Area, generally characterised by high passenger volumes, frequent services and significant trip attractors along the routes.

It comprises 16 radial corridors, three orbital corridors and six regional corridors. The radial corridors, as extracted from the GDA Transport Strategy, are shown in Image 2.2 (reproduced from Figure 5.5 in the GDA Transport Strategy (routes presented are indicative only)).

During the non-statutory public consultations and the route selection process, the 16 radial routes were considered separately. However, in certain instances a number of radial routes were then combined where they



were considered to have geographical associations or where it was considered there was a functional interdependence that would be best addressed by the combining of routes. This combining of routes resulted in the 16 radial routes being brought together to form the 12 BusConnects Schemes, which are listed below in Section 2.2.1.6.

The GDA Transport Strategy recognised that these corridors are generally characterised by discontinuity, whereby the corridors currently have dedicated bus lanes along only less than one third of their lengths on average which means that for most of the journey, buses and cyclists are sharing space with general traffic and are negatively affected by the increasing levels of congestion. This results in delayed buses and unreliable journey times for passengers.

The GDA Transport Strategy states that it is therefore intended to provide continuous bus priority, as far as is practicable, along the core bus routes, with the objective of supporting a more efficient and reliable bus service with lower journey times, increasing the attractiveness of public transport in these areas and facilitating a shift to more sustainable modes of transport.

There are three main bus corridors in the north central Dublin area linking the outer suburbs of Swords, Ballymun and Finglas to the City Centre. The latter two corridors from Ballymun and Finglas are included in this Proposed Scheme.

There is a moderate level of bus priority provision of up to 49% of the length of the overall Proposed Scheme corridor. At one key location along the corridor the existing bus lane is shared with parking / loading facilities at the off-peak period. Buses and cyclists share combined cycle / bus lanes along parts of the route where no segregated cycling infrastructure is available. This is further discussed in Section 2.2.2.

The Core Bus Network study included two recommended routes from Ballymun and Finglas to the City Centre on the basis of the need to serve significant demand along this entire corridor, and the need to address service deficiencies (lack of bus priority and associated journey time reliability) for a high level of scheduled bus services already operating along this corridor.

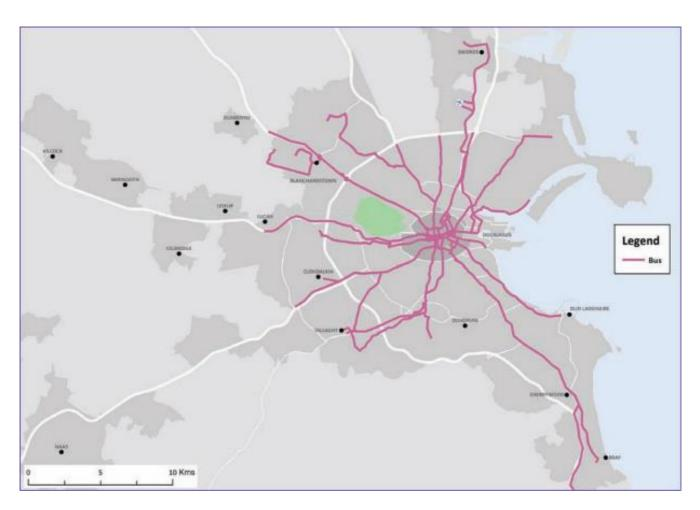


Image 2.2: 2035 Core Bus Network - Radial Corridors

The need for the Proposed Scheme is supported by the objective of the GDA Transport Strategy to provide continuous bus priority, as far as is practicable, along the core bus route, that supports a more efficient and reliable bus service with lower journey times.

2.2.1.5 The BusConnects Programme

The BusConnects Programme seeks to greatly improve bus services in Irish cities, including Dublin, so that journeys by bus will be fast, reliable, punctual, convenient and affordable. As set out in a later section below, BusConnects is part of the Government's policy to improve public transport and address climate change in Dublin and other cities. BusConnects is included as a specific policy objective of Project Ireland 2040 – The National Development Plan 2021 – 2030 (Government of Ireland 2021a) and the Climate Action Plan 2021 (Government of Ireland 2021b).

The full programme for BusConnects Dublin includes a range of interlinked and complementary proposals including:

- Management elements: Redesigning the network to increase the number of homes, jobs and services with coverage, improving orbital accessibility and restructuring radial routes into spines;
- Technological elements: Introducing new ticketing systems to improve convenience and reduce dwell time at bus stops;
- Fleet elements: Replacing the bus fleet with low emission vehicles, introducing branding and livery to give a new 'look and feel';
- Policy elements: Introducing a 90-minute ticket to remove the financial penalty for interchanging between buses or changing mode during trips; and



 Infrastructure elements: Creating infrastructure to separate buses and cyclists from other traffic to make sustainable travel a faster, safer and more reliable choice. Developing interchange hubs and improving pedestrian facilities around bus stops.

BusConnects Dublin is a suite of transformative changes to the bus system, intended to make it more efficient, faster, reliable and easier to use. The BusConnects Dublin programme contains nine elements, one of which is the BusConnects Dublin – Core Bus Corridor Infrastructure Works (the CBC Infrastructure Works). The nine elements are:

- · CBC Infrastructure Works;
- Dublin Area Bus Network Redesign;
- Transitioning to a new low emissions bus fleet;
- State of the art ticketing system;
- Cashless payment system;
- Simpler fare structure;
- New Park and Ride sites in key locations;
- New bus livery providing a common style across all operators; and
- New bus stops and shelters with better signage and information.

The CBC Infrastructure Works are needed because they will provide enhanced walking, cycling and bus infrastructure on this key access corridor in the Dublin region, which will enable and deliver efficient, safe, and integrated sustainable transport movement along the corridor.

Each of the other elements individually brings its own benefits, but there are cumulative benefits that are dependent on the completion of the entire programme, given the network interdependencies between measures. The effectiveness of the programme is more than the sum of its parts. For example, some additional bus patronage will be attracted by simply adding new services and redesigning the network, but it will take an increase in speed and reliability to reach a wider segment of the market. Addressing fares and making the system easier to use will bring another market segment on board. Additionally, bringing all these changes to people's attention so that they can take advantage of the new opportunities would be difficult without refreshing the information system, the bus livery and the waiting environment.

The implementation of these other elements will progress independently of the CBC Infrastructure Works element.

The CBC Infrastructure Works brings a range of benefits as an element in its own right. However, the CBC Infrastructure Works is also integral to realising the fullest potential of the other elements.

In the absence of the Proposed Scheme, bus services will operate in a more congested environment, leading to higher journey times for buses and lower reliability which will lead to reduced levels of public transport use, making the bus system far less attractive and less resilient to higher levels of growth. The absence of walking and cycling measures that the Proposed Scheme will provide will significantly limit the potential to grow those modes into the future.

2.2.1.6 The CBC Infrastructure Works

The radial Core Bus Corridors identified in the GDA Transport Strategy (NTA 2016a), as modified in the light of more detailed assessment, are to be delivered under the CBC Infrastructure Works. The CBC Infrastructure Works will deliver approximately 230km of dedicated bus lanes and 200km of cycle tracks along 12 stand-alone Core Bus Corridor Schemes, which includes the Proposed Scheme.

The 12 stand-alone Core Bus Corridor Schemes to be delivered under the CBC Infrastructure Works are shown in Image 2.3 and are listed here:

- Clongriffin to City Centre Core Bus Corridor Scheme;
- Swords to City Centre Core Bus Corridor Scheme;
- Ballymun / Finglas to City Centre Core Bus Corridor Scheme (the Proposed Scheme);



- Blanchardstown to City Centre Core Bus Corridor Scheme;
- Lucan to City Centre Core Bus Corridor Scheme;
- Liffey Valley to City Centre Core Bus Corridor Scheme;
- Tallaght / Clondalkin to City Centre Core Bus Corridor Scheme;
- Kimmage to City Centre Core Bus Corridor Scheme;
- Templeogue / Rathfarnham to City Centre Core Bus Corridor Scheme;
- Bray to City Centre Core Bus Corridor Scheme;
- Belfield / Blackrock to City Centre Core Bus Corridor Scheme; and
- Ringsend to City Centre Core Bus Corridor Scheme.

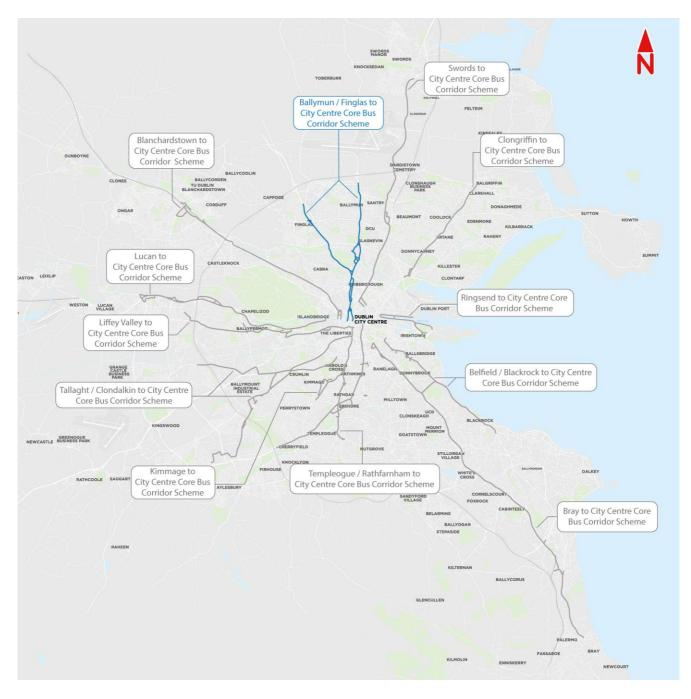


Image 2.3: CBC Infrastructure Works



The CBC Infrastructure Works will typically run along existing trunk bus routes, connecting residential suburbs, retail and village areas and metropolitan urban centres along the route and the City Centre.

Section 5.5.4 of the GDA Transport Strategy states that:

'A number of the Core Radial Bus Corridors are proposed to be developed as Bus Rapid Transit routes, where the passenger numbers forecast on the routes are approaching the limits of conventional bus route capacity.'

As design and planning work was progressed by the BusConnects Infrastructure team, it became clear that the level of differentiation between the Bus Rapid Transit (BRT) corridors and the Core Bus Corridors would, ultimately be limited, and that the radial Core Bus Corridors should be developed to provide a similarly high level of priority service provision (i.e. to provide consistency in terms of bus priority and infrastructure to support all bus services).

The Proposed Scheme connecting Ballymun / Finglas to the City Centre serves a significant public transport demand between these locations.

The Dublin Area Bus Network Redesign Revised Proposal (October 2019) (NTA 2019b) presented information on 'patterns of demand'. Image 2.4 is an extract of the Combined Activity Density map for areas local to the Proposed Scheme, which combines residential, employment, and student enrolment densities to approximate the total effect of all densities in representing potential demand for public transport. Image 2.5 is an extract from the Average Daily Patronage Heatmap, which presents information on daily average weekday boardings along the Proposed Scheme route. Note these images are based on patronage levels in 2019. The Proposed Scheme is superimposed on the images for context.

Image 2.4 and Image 2.5 demonstrate the catchments which are proposed to be served by the sustainable transport infrastructure within the Proposed Scheme.

Further detail is provided in Chapter 6 (Traffic & Transport) on the modelling and transport analysis carried out as part of the EIAR, which assesses the impact of the Proposed Scheme against key metrics and comparatively between the 'Do Minimum' and 'Do Something' (i.e. with the Proposed Scheme) scenarios.

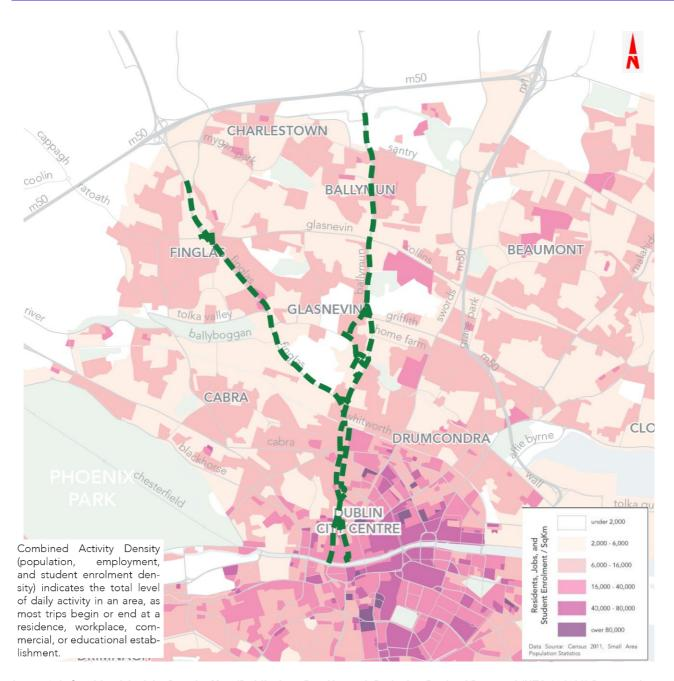


Image 2.4: Combined Activity Density Map (Dublin Area Bus Network Redesign Revised Proposal (NTA 2019b)) Proposed Scheme Highlighted in Green

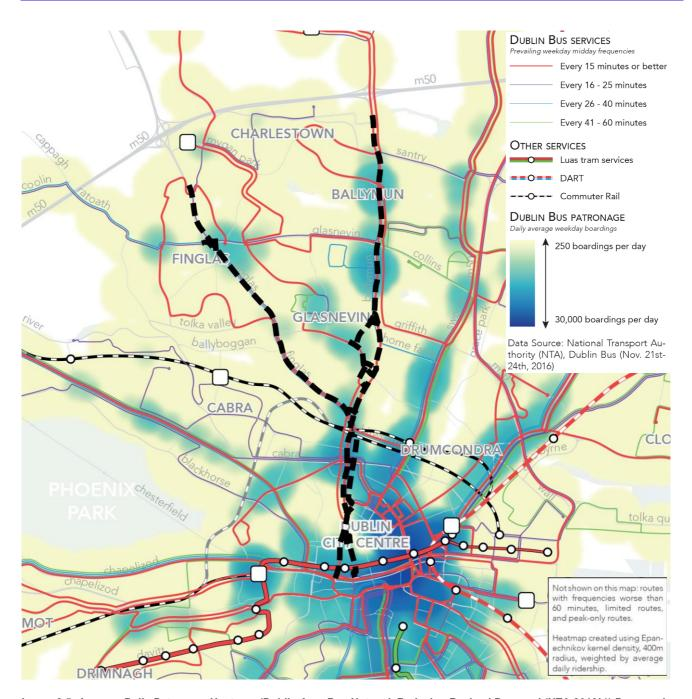


Image 2.5: Average Daily Patronage Heatmap (Dublin Area Bus Network Redesign Revised Proposal (NTA 2019b)) Proposed Scheme Highlighted in Black

2.2.2 The Local Transport Need

The local transport need supporting the Proposed Scheme is summarised in this Section, with the existing baseline transport environment presented in further detail in Chapter 6 (Traffic & Transport).

There are sections along the route of the Proposed Scheme with poor bus priority resulting in poor journey time reliability, particularly at peak times. Automatic Vehicle Locator (AVL) data from existing bus services operating along the Proposed Scheme corridor has been used to examine the current standard deviation for bus services along the corridor, as shown in Table 2.1.

Table 2.1: Current Bus Journey Time Standard Deviation (Minutes)

Section	AM Peak Inbound	PM Peak Inbound	AM Peak Outbound	PM Peak Outbound
Ballymun Section	7.48	10.17	10.16	11.09
Finglas Section	9.68	7.73	7.15	8.72

The AVL data indicates that current bus journey times have a standard deviation of approximately 11 minutes along the Ballymun Section and approximately 9 minutes on the Finglas Section of the Proposed Scheme, and with any further increases in traffic levels, these issues are expected to be exacerbated. In addition to impacting on bus passengers, longer and less reliable bus services also require operators to use additional buses to maintain headways to fill gaps in the timetable. Aligned to this, the remaining sections of un-prioritised bus network can lead to clustering of buses which, in turn, means stops can become overcrowded, creating delays in boarding and alighting and the imbalanced use of bus capacity.

Within the extents of the Proposed Scheme route, bus priority infrastructure is currently provided along approximately 47% (outbound) and 51% (citybound), cumulatively equating to approximately 49% of the length of the route. The Proposed Scheme will facilitate 100% bus priority and complement the rollout of the Dublin Area Bus Network Redesign to deliver improved bus services on the route. This will improve journey times for buses, enhance their reliability and provide resilience to congestion.

One of the key objectives of the Proposed Scheme is to enhance interchange between the various modes of public transport operating in the city and wider metropolitan area. The CBC Infrastructure Works, including the Proposed Scheme, are being developed to provide improved existing or new interchange opportunities with other existing and planned transport services, including:

- DART stations;
- Existing Dublin Bus and other bus services;
- The GDACNP (NTA 2013);
- Future public transport proposals such as the DART + Programme and MetroLink; and
- Supporting the ongoing roll out of Dublin Bus Network Redesign as part of BusConnects.

The Proposed Scheme will commence on R108 Ballymun Road at its junction with St. Margaret's Road, just south of M50 Motorway Junction 4. The Ballymun Section of the Proposed Scheme will be routed along the R108 on Ballymun Road, St. Mobhi Road, Botanic Road, Prospect Road, Phibsborough Road, Constitution Hill, and R132 Church Street, as far as R148 Arran Quay at the River Liffey on the western edge of Dublin City Centre. Priority for buses will be provided along the entire route, consisting primarily of dedicated bus lanes in both directions, where feasible, with alternative measures proposed at particularly constrained locations such as at R108 St. Mobhi Road. A complementary cycle route is proposed along the Royal Canal Bank in Phibsborough.

The Finglas Section of the Proposed Scheme will commence on R135 Finglas Road at the junction with R104 St. Margaret's Road and will be routed along R135 Finglas Road as far as Hart's Corner in Phibsborough, where it will join the Ballymun Section of the Proposed Scheme. Priority for buses will be provided along the entire route, consisting of dedicated bus lanes in both directions. Continuous segregated cycle tracks will be provided from the Church Street Junction in Finglas to Hart's Corner. No cycle tracks are proposed along the Finglas Bypass at the northern end of the Proposed Scheme, where more suitable routes are available along local streets.

There are many local destinations along the Proposed Scheme and more specifically on the Ballymun Section that generate demand for public transport, walking and cycling, as follows, from north to south:

- Employment and retail sites at the northern end of R108 Ballymun Road to the west at Ikea and Decathlon and other businesses, and to the east in the Northwood area including Gulliver's Retail Park;
- Ballymun Town Centre with a variety of retail, civic and other services, including a number of large educational centres such as Trinity Comprehensive School;
- Dublin City University (DCU) on R103 Collins Avenue, with associated sports facilities on the western side of R108 Ballymun Road;
- A cluster of local services at the junction of St. Pappin Road, opposite DCU;



- Public parks and open spaces: Albert College Park adjoining DCU, Griffith Park along the River Tolka, the National Botanic Gardens at Glasnevin, The Royal Canal Greenway and Royal Canal Bank Park extending southwards, and King's Inns Park on R108 Constitution Hill;
- Numerous schools and educational facilities along the Proposed Scheme and in the nearby areas;
- Sports clubs such as Na Fianna GAA Club and Home Farm Football Club at R108 St. Mobhi Road and Charleville Lawn Tennis Club on Whitworth Road at Hart's Corner;
- Glasnevin Village on the western side of the Ballymun Section;
- A cluster of retail and commercial services at Hart's Corner just north of Phibsborough;
- Croke Park football stadium, 1.3km to the east along the Royal Canal;
- Phibsborough Village, a significant local centre in the north city, including Dalymount Park football stadium (to be renovated);
- The Mater Hospital, 300m to the east of Phibsborough along R101 North Circular Road;
- Dublin City Centre core business district to the south-east of the Ballymun Section and linked for walking and cycling along a quiet streets route via Royal Canal Bank and Geraldine Street to Blessington Street and Parnell Square;
- The Grangegorman campus of Technological University Dublin, just west of the Proposed Scheme at Broadstone, with Bolton Street College (Engineering & Built Environment) a short distance to the east and linked through King's Inns Park;
- The Markets Area to the east, and Smithfield / Stoneybatter area to the west at the southern end of the Ballymun Section, with numerous activities associated with legal services at the Four Courts; and
- The western part of the City Centre, south of the River Liffey, including DCC offices at Wood Quay, and the Thomas Street area to the west including the National College of Art and Design (NCAD).

Along the Finglas Section there are local destinations that generate demand, as follows, from north to south:

- A large number of employment sites to the north of Finglas Village adjoining M50 Motorway Junction
 5, at Charlestown and Jamestown Road;
- Finglas Village, a significant local centre in the northern suburbs with a wide range of retail, commercial and other services;
- Clearwater Shopping Centre and retail park, approximately 0.5km to the south of Finglas Village;
- Tolka Valley Park to the west, with connections across R135 Finglas Road to the residential area to the east on the northern side of the river;
- A major employment zone at the Dublin Industrial Estate on the western side at Ballyboggan Road and Slaney Road;
- Glasnevin Cemetery on the northern side of R135 Finglas Road, which is a tourism destination for historic graves of national importance. There is an extension of the cemetery on the southern side of R135 Finglas Road at Claremont Lawns, with a small car park; and
- St. Vincent's Boys primary and secondary schools at the southern end of R135 Finglas Road beside Hart's Corner.

In terms of the need to improve facilities for cyclists, as referenced in Section 2.2.1.3, as part of the GDACNP, there are three primary radial cycle routes (radial cycle routes 3, 4 and 5) and one primary orbital cycle route (N04), as well as three secondary orbital cycle routes (including N01, N03, N04) along the route of the Proposed Scheme.

Segregated cycling facilities are currently provided along approximately 60% of the Proposed Scheme. The remaining extents have non-segregated cycle lanes or cyclists must cycle in the bus lanes where provided, with no provisions in some critical places such as on parts of the Hart's Corner traffic gyratory system. High-quality cycle facilities in the Proposed Scheme will increase to 93% consisting mainly of segregated cycle tracks in both directions and the remainder using quiet streets. Additional and improved crossing facilities for pedestrians and cyclists will be provided at all junctions and at numerous places in mid-block between junctions for better permeability generally.



The Ballymun Section and the Finglas Section corridors currently cater for the following bus routes (prior to the implementation of the Revised Bus Network):

- Route 4 from Harristown to Monkstown;
- Route 9 from Charlestown (Finglas) to Greenhills;
- Route 11 from Glasnevin to Sandyford Business District;
- Route 13 from Harristown to Grange Castle;
- Route 17a (orbital) from Blanchardstown to Kilbarrack;
- Route 40 / 40b / 40d from Charlestown (Finglas) to Liffey Valley Shopping Centre;
- Route 42d: Portmarnock to DCU,
- Route 70d: Dunboyne to DCU,
- Route 83 / 83a from Harristown to Kimmage;
- Route 104 (orbital) from Dublin City University to Clontarf;
- Route 140 from IKEA Ballymun via Finglas to Palmerstown;
- Route 155 from IKEA Ballymun to Bray;
- Bus Éireann Route 103 from Dublin to Ratoath, Co. Meath;
- Bus Éireann Route 109 from Dublin to Cavan; and
- Route 980 from Dublin to Carrickmacross, Co. Monaghan.

As part of the BusConnects Revised Bus Network proposals, the Proposed Scheme will serve the E-Spine and F-Spine bus services. Image 2.6 is an extract from the new Dublin Area Bus Network Map (NTA 2020) and shows the E-Spine and F-Spine interfaces with the Proposed Scheme between Ballymun and Finglas and the City Centre, respectively. Demand for travel by bus is anticipated to continue to grow in this corridor into the future, in line with population growth. The bus priority measures forming part of the Proposed Scheme are required to accommodate this growth in travel demand and to facilitate the revised bus network (E-Spine and F-Spine) by providing journey time and reliability savings for passengers. This will ensure that the projected growth in passenger demand is facilitated and protected from increasing congestion, providing resilience which can in the future cater for additional bus service provision.



Image 2.6: Extract from Revised Bus Network - North Central Sector

In delivering the physical infrastructure necessary for continuous bus priority, together with improvements for walking and cycling, the Proposed Scheme will significantly address many of the deficiencies in the existing environment. As such, it will actively enhance the capacity and potential of the transport system, and support the



delivery of an efficient, low carbon and climate resilient public transport service, which supports the achievement of Ireland's emission reduction targets.

2.3 Policy Context

The Proposed Scheme, which is part of the CBC Infrastructure Works, is a key measure that delivers on commitments within the National Development Plan 2021 – 2030 (Government of Ireland 2021a), GDA Transport Strategy (NTA 2016a), Climate Action Plan 2021 (Government of Ireland 2021b) and the Climate Action and Low Carbon Development (Amendment) Act 2021 (the 2021 Climate Act).

Further information on the planning and policy context for the Proposed Scheme is provided in the Planning Report which is included in Appendix A2.1 in Volume 4 of this EIAR.

2.3.1 International Policy

2.3.1.1 United Nations 2030 Agenda

In September 2015, Transforming Our World, the 2030 Agenda for Sustainable Development (the 2030 Agenda) was adopted by all 193 Member States of the United Nations (UN) (UN 2015). The 2030 Agenda aims to deliver a more sustainable, prosperous, and peaceful future for the entire world, and sets out a framework for how to achieve this by 2030. This framework is made up of 17 Sustainable Development Goals (SDGs) which cover the social, economic, and environmental requirements for a sustainable future which are shown in Image 2.7.



Image 2.7: The 17 SDGs (UN 2015)

The SDGs are integrated, and they recognise that action in one area will affect outcomes in others, and that development must balance social, economic and environmental sustainability. SDG 9 and SDG 11 are relevant to the Proposed Scheme and are outlined in Table 2.2.



Table 2.2: SDGs Relevant to the Proposed Scheme

Goal 9: Build resilient infrastructure, promote inclusive and sustainable industrialization and foster innovation			
Target 9.1 Develop quality, reliable, sustainable, and resilient infrastructure, including regional and trans-border infrastructure, to support economic development and human wellbeing, with a focus on affordable and equitable access for all			
Goal 11: Make cities and human settlements inclusive, safe, resilient, and sustainable			
Target 11.2 By 2030, provide access to safe, affordable, accessible, and sustainable transport systems for all, improving road safety, notably by expanding public transport, with special attention to the needs of those in vulnerable situations, women, children, persons with disabilities and older persons.			

The need for the Proposed Scheme is supported by the goals and targets set out in the relevant SDGs. It will provide for enhanced walking, cycling and bus infrastructure, which will subsequently enable more efficient, safe and integrated sustainable transport movement along this corridor.

In Ireland, the SDGs are being implemented through the National Implementation Plan 2018 - 2020 (Government of Ireland 2018c), which is in direct response to the 2030 Agenda for sustainable development. It provides a whole-of-government approach to implement the 17 SDGs (see brief description later in the National Policy Section (Section 2.3.3).

2.3.2 European Union Law and Policy

2.3.2.1 Sustainable and Smart Mobility Strategy 2020

The Sustainable and Smart Mobility Strategy (European Commission 2020) sets out a number of goals as to how people will move within and between cities in the future. It has identified 82 initiatives which have been categorised into 10 'flagships.'

The flagship relevant to the Proposed Scheme is 'Flagship 3 – Making interurban and urban mobility more sustainable and healthy'. It states that:

'increasing the modal shares of collective transport, walking and cycling, as well as automated, connected and multimodal mobility will significantly lower pollution and congestion from transport, especially in cities and improve the health and well-being of people. Cities are and should therefore remain at the forefront of the transition towards greater sustainability.'

A target of the Sustainable and Smart Mobility Strategy relevant to the Proposed Scheme is to double cycling infrastructure in cities within the EU to 5,000km in the next decade.

The need for the Proposed Scheme is supported by the objectives of the EU's Sustainable and Smart Mobility Strategy through significant investment in cycle and pedestrian infrastructure, in addition to bus priority, along the route of the Proposed Scheme, thereby supporting and encouraging growth in active travel and sustainable public transport usage.

2.3.2.2 European Green Deal 2019

The European Green Deal (EGD) (European Commission 2019) sets out ambitious policies aimed at cutting emissions and preserving the natural environment. Pursuant to Regulation (EU) 2021/1119 of the European Parliament and of the Council of 30 June 2021 establishing the framework for achieving climate neutrality and amending Regulations (EC) No 401/2009 and (EU) 2018/1999, the binding EU 2030 climate target shall be a domestic reduction of net greenhouse gas emissions (emissions after deduction of removals) by at least 55% compared to 1990 levels, by 2030. In addition to binding legislation and other initiatives adopted at EU level, all sectors of the economy, including transport, must play a role in contributing to the achievement of climate neutrality within the EU by 2050.

As indicated in the EGD, on 9 December 2020, the European Commission adopted a communication entitled Sustainable and Smart Mobility Strategy - Putting European transport on track for the future (European Commission 2020). The Sustainable and Smart Mobility Strategy sets out a roadmap for a sustainable and smart



future for European transport, with an action plan towards an objective to deliver a 90% reduction in emissions from the transport sector by 2050.

The Sustainable and Smart Mobility Strategy has the objective of 'accelerating the shift to sustainable and smart mobility' and requires that, '[t]he EU transport system and infrastructure will be made fit to support new sustainable mobility services that can reduce congestion and pollution, especially in urban areas'. It is noted that pollution is concentrated the most in cities and that a combination of measures is needed which includes 'improving public transport and promoting active modes of transport such as walking and cycling.'

The Proposed Scheme is necessary, in conjunction with a range of other initiatives, to attain the objectives of the EGD, through significant investment in cycle and pedestrian infrastructure, in addition to bus priority, thereby supporting and encouraging growth in active travel and sustainable public transport usage.

2.3.3 National Policy

2.3.3.1 Project Ireland 2040 - National Development Plan 2021 - 2030

Project Ireland 2040 is the government's long-term overarching strategy to make Ireland a better country for all its people. The National Development Plan 2021 - 2030 (hereafter referred to as the revised NDP) (Government of Ireland 2021a) and Project Ireland 2040 - National Planning Framework (hereafter referred to as the NPF) (Government of Ireland 2018a) combine to form Project Ireland 2040. The National Development Plan 2018 – 2027 (hereafter referred to as the NDP) (Government of Ireland 2018b) and the NPF were adopted in May 2018. The review of the NDP was originally planned for 2022 but this was brought forward in an effort to stimulate the economy and bring about an 'Infrastructure-led recovery' and 'green recovery' in the wake of COVID-19. The revised NDP was adopted in October 2021.

The revised NDP is the National capital investment strategy plan. It sets out the framework of expenditure commitments to secure the Strategic Investment Priorities to the year 2030 and support the delivery of the 10 National Strategic Outcomes (NSOs) identified in the NPF and described in Section 2.3.3.4, as applicable to the Proposed Scheme. The revised NDP, under Section 4.1 (National Strategic Outcomes), sets out 'This National Development Plan will incorporate a total public investment of €165 billion over the period 2021-2030.'

Under the heading 'Major investments', the NDP sets out that:

'This NDP will be the largest and greenest ever delivered in Ireland, with a particular focus on supporting the largest public housing programme in the history of the state. While many of the investments in his NDP are already well known and have been progressing through planning for some time (e.g. BusConnects), there are a range of investments which are new or enhanced in the NDP. A selection of these are listed below.'

This includes under NSO4 'Sustainable Mobility', 'BusConnects for Ireland's Cities'.

In Section 3.9, 'Catalysing the shift towards accessibility-based mobility systems', it comments that:

'The greenhouse gas emissions associated with public transport will be addresses by replacing diesel buses with lower emitting alternatives under the BusConnects programme.'

Figure 5.4 'Selection of Major Regional Investments Planned in the National Development Plan' includes in the section entitled 'Selection of Investments for the Eastern and Midland Region'. Inter alia: BusConnects.

The revised NDP sets out a programme of investment that includes indicative Exchequer allocations. BusConnects is specifically identified as one of the five 'Strategic Investment Priorities' that aligns with NSO4 (Sustainable Mobility) of the NPF. The revised NDP outlines under the heading 'Sustainable Mobility' that:

'The National Planning Framework (NPF) recognises the importance of significant investment in sustainable mobility (active travel and public transport' networks if the NPF population growth targets



are to be achieved. Investing in high quality sustainable mobility will improve citizens' quality of life, support our transition to a low-carbon society and enhance our economic competitiveness.'

It continues:

'Improved and expanded sustainable mobility services and infrastructure can also act as an enabler of the NPF's commitment toward the compact growth of the cities, towns and villages within their existing urban footprint.'

It further states:

'....transport led development will become an increasingly important area of investment focus for the sustainable mobility programme over the period of the NDP.'

It also highlights that:

'The NDP provides for significant investment in active travel, bus and rail infrastructure over the next ten years in terms of expanding sustainable mobility options in our cities, towns and villages.' It continues 'In the previous NDP, the Transport sector had an allocation of approximately €21 billion for the period 2018-2027. The revised NDP sets out further ambitious plans to enhance public transport, active travel options and the connectivity of communities throughout Ireland. Transport projects by their nature are delivered over a multi-year horizon. The scale of the Transport-related requirements under the revised NDP amounts to c. €35 billion in total over 2021-2030.'

Under the heading 'Sectoral Strategies' it makes reference to 'The Climate Action Plan' and recognises 'that Ireland must achieve a significant modal shift from car to active travel and public transport if we are to achieve our target of a 51% reduction in Green House Gas emissions by 2030 and ultimately net zero by 2050.'

In regard to 'Active Travel', the revised NDP comments:

'This NDP represents a step-change in the approach towards funding active travel in Ireland. Over the next 10 years approximately €360 million per annum will be invested in walking and cycling infrastructure in cities, town and villages across the country, including Greenways.' It continues 'The investment proposed for the major urban centres over the next 5 years will target over 700km of improved walking and cycling infrastructure delivered across the five cities.'

Specifically in regard to BusConnects, the revised NDP outlines the following:

'Transformed active travel and bus infrastructure and services in all five of Ireland's major cities is fundamental to achieving the overarching target of 500,000 additional active travel and public transport journeys by 2030.'

It also sets out that:

'BusConnects will overhaul the current bus system in all five cities by implementing a network of 'next generation' bus corridors (including segregated cycling facilities) on the busiest routes to make journeys faster, predictable and reliable. BusConnects will enhance the capacity and potential of the public transport system by increasing and replacing the bus fleets with low emission vehicles and introducing a new system of ticketing known as Next Generation Ticketing and cashless payments. Increasing the attractiveness of the bus systems in the cities will encourage modal shift away from private car use, leading to a reduction in congestion and associated costs in the major urban areas. Over the lifetime of this NDP, there will be significant progress made on delivering BusConnects with the construction of Core Bus Corridors expected to be substantially complete in all five cities by 2030.'

The Proposed Scheme, forming part of the CBC Infrastructure Works within the overall BusConnects Programme, is therefore identified as a component of a 'Strategic Investment Priority', with an associated investment commitment, which has been determined as central to the delivery of the NPF vision. The Proposed Scheme is an integral part of Ireland's policy to reduce emissions by providing the infrastructure necessary to deliver a



sustainable transport network. The Proposed Scheme will facilitate continued planned and forecasted population growth in the GDA, and along the route of the Proposed Scheme, by meeting existing and future travel demand through investment in a sustainable transport network and services. As required in the revised NDP, the Proposed Scheme will provide the infrastructure needed to help facilitate a modal shift from private car to public transport, cycling and walking. It will also bring to fruition a 'Strategic Investment Priority' of the revised NDP to help deliver the full 'BusConnects programme'.

2.3.3.2 Revised National Development Plan (NDP)

It is noted that the explanatory text under each NSO within the NPF (Government of Ireland 2018a) has not been fully replicated within the revised NDP (Government of Ireland 2021a). Table 2.3 sets out some changes in the explanatory wording of each applicable NSO between the NPF and the revised NDP.

Table 2.3: NSO Objective Differences NPF and Revised NDP

NPF - NSO	Revised NDP - NSO Explanatory Text	Consideration of Explanatory Text Changes Between NPF and Revised NDP
NSO1 Compact Growth 'Carefully managing the sustainable growth of compact cities, towns and villages will add value and create more attractive places in which people can live and work. All our urban settlements contain many potential development areas, centrally located and frequently publicly owned, that are suitable and capable of re-use to provide housing, jobs, amenities and services, but which need a streamlined and co-ordinated approach to their development, with investment in enabling infrastructure and supporting amenities, to realise their potential. Activating these strategic areas and achieving effective density and consolidation, rather than more sprawl of urban development, is a top priority.'	NSO1 Compact Growth 'Carefully managing the sustainable growth of compact cities, towns and villages will add value and create more attractive places in which people can live and work. All our urban settlements contain many potential development areas, centrally located and frequently publicly owned, that are suitable and capable of being developed to provide housing, jobs, amenities and community services, but which need a streamlined and co-ordinated approach to their development, with investment in enabling infrastructure and supporting amenities, to realise their potential. Activating these strategic areas and achieving effective density and consolidation, rather than more sprawl of urban development, is a top priority.'	The explanatory text in the revised NDP mostly mirrors that within the NPF. The only change is the insertion of the word 'community' when it refers to services that have the potential to be developed within urban settlement 'potential development areas'.
NSO2 Enhanced Regional Accessibility 'A co-priority is to enhance accessibility between key urban centres of population and their regions. This means ensuring that all regions and urban areas in the country have a high degree of accessibility to Dublin, as well as to each other. Not every route has to look east and so accessibility and connectivity between places like Cork and Limerick, to give one example, and through the Atlantic Economic Corridor to Galway as well as access to the North- West is essential.'	NSO2 Enhanced Regional Accessibility The revised NDP does not fully replicate the explanatory text as set out under the NPF. However, it does comment (inter alia), as follows: 'This National Strategic Outcome seeks to enhance intra-regional accessibility through improving transport links between key urban centres of population and their respective regions, as well as improving transport links between the regions themselves.'	The revised NDP maintains the objectives of NPF NSO2 and emphasises improving transport links as a means to enhancing intra-regional accessibility.
NSO4 Sustainable Mobility 'In line with Ireland's Climate Change mitigation plan, we need to progressively electrify our mobility systems moving away from polluting and carbon intensive propulsion systems to new technologies such as electric vehicles and introduction of electric and hybrid traction systems for public transport fleets, such that by 2040 our cities and towns will enjoy a cleaner, quieter environment free of combustion engine driven transport systems.'	NSO4: Sustainable Mobility The revised NDP does not fully replicate the explanatory text as set out under the NPF. However, it does comment (inter alia), as follows: 'The National Planning Framework (NPF) recognizes the importance of significant investment in sustainable mobility (active travel and public transport) networks if the NPF population growth targets are to be achieved. Investing in high-quality sustainable mobility will improve citizens' quality of life, support our transition to a low-carbon society and enhance our economic competitiveness.'	The revised NDP maintains the objectives of NPF NSO4 and includes added emphasis on active travel and public transport as a means to support Ireland's transition to a 'low-carbon society and enhance our economic competitiveness.'
NSO5 A Strong Economy supported by Enterprise, Innovation and Skills	NSO5 A Strong Economy supported by Enterprise, Innovation and Skills	The revised NDP maintains the objectives of NPF NSO5 and places added emphasis on providing high quality jobs and



NPF - NSO Revised NDP - NSO Explanatory Text Consideration of Explanatory Text Changes Between NPF and Revised 'This will depend on creating places that The revised NDP does not fully replicate employment opportunities. In addition, it can foster enterprise and innovation and the explanatory text as set out under the acknowledges the impacts of Brexit, COVID-19, digitisation and the transition to attract investment and talent. It can be NPF. However, it does comment (inter achieved by building regional economic alia), as follows: 'A competitive, innovative a 'low carbon economy'. drivers and by supporting opportunities to and resilient enterprise base is essential to diversify and strengthen the rural economy, provide high-quality jobs and employment to leverage the potential of places. opportunities for people to live and prosper Delivering this outcome will require the in all regions. The next decade will see coordination of growth and place making profound changes in our economy and with investment in world class society. While the impacts of Brexit and the infrastructure, including digital connectivity, Covid-19 pandemic will continue to and in skills and talent to support economic challenge businesses in the first part of the competitiveness and enterprise growth.' decade, the digitization of entire sectors and the transition to a low-carbon economy will be even more transformative. **NSO6 High-Quality International NSO6 High-Quality International** The revised NDP maintains the objectives Connectivity Connectivity of NPF NSO6 and includes in the explanatory text not only aims to improve 'This is crucial for overall international The revised NDP does not fully replicate international connections via airports and the explanatory text as set out under the competitiveness and addressing ports but also the need to enhance the opportunities and challenges from Brexit NPF. However, it does comment (inter 'surface connectivity' to same. through investment in our ports and alia), as follows: 'As an island, continued investment in our port and airport airports in line with sectoral priorities connections to the UK, the EU and the rest already defined through National Ports Policy and National Aviation Policy and of the world, is integral to underpinning international competitiveness. It is also signature projects such as the second central to responding to the challenges as runway for Dublin Airport and the Port of Cork - Ringaskiddy Redevelopment. well as the opportunities arising from It also comments 'Plans for strengthening surface connectivity to ports and airports will continue to be prioritised." **NSO7 Enhanced Amenity and Heritage** The revised NDP maintains the objectives **NSO7 Enhanced Amenity and Heritage** The revised NDP does not fully replicate of NPF NSO7. 'This will ensure that our cities towns and villages are attractive and can offer a good the explanatory text as set out under the quality of life. It will require investment in NPF. However, it does comment (inter well-designed public realm, which includes alia), as follows: 'Investment in our heritage public spaces, parks and streets, as well as has the dual benefit of protecting our recreational infrastructure. It also includes natural and historic built environment while amenities in rural areas, such as national improving health, wellbeing and providing a and forest parks, activity-based tourism catalyst for the economy through the and trails such as greenways, blueways development of recreational activities and and peatways. This is linked to and must the expansion of tourism as appropriate integrate with our built, cultural and natural within heritage sites. Keeping this national tourism product intact, enhanced, heritage, which has intrinsic value in defining the character of urban and rural developed and promoted will help secure areas and adding to their attractiveness the long-term viability of sustainable and sense of place. tourism incomes and will need to be a priority going forward. **NSO8 Transition to a Climate-Neutral** NSO8 Transition to a Low Carbon and The revised NDP has changed the NPF **Climate Resilient Society** and Climate-Resilient Society wording for NSO8 and replaces 'low carbon' with 'climate neutral'. Climate 'The National Climate Policy Position The revised NDP does not fully replicate neutral implies removing all greenhouse establishes the national objective of the explanatory text as set out under the gases to zero which appears to be a achieving transition to a competitive, low NPF. However, it does comment (inter greater government commitment than to carbon, climate-resilient and alia), as follows: aspire to a 'low carbon' society. environmentally sustainable economy by 'The next 10 years are critical if we are to The revised NDP refers to the 'climate 2050. This objective will shape investment address the climate crisis and ensure a choices over the coming decades in line crisis' and the carbon reduction safe and bright future for the planet, and all with the National Mitigation Plan and the commitments made within 2021 Climate of us on it. In Ireland we have significantly National Adaptation Framework. New Act. This new legislation places a greater stepped up our climate ambition. The energy systems and transmission grids will sense of urgency and importance on Climate Action and Low Carbon be necessary for a more distributed, addressing climate change. Development (Amendment) Act 2021 renewables-focused energy generation commits us to a 51% reduction in our system, harnessing both the considerable overall greenhouse gas emissions by 2030, on-shore and off-shore potential from and to achieving net zero emissions no energy sources such as wind, wave and later than by 2050." solar and connecting the richest sources of 'The investment priorities included in this that energy to the major sources of chapter must be delivered to meet the demand. targets set out in the current and future Climate Action Plans, and to achieve our



NPF - NSO	Revised NDP - NSO Explanatory Text	Consideration of Explanatory Text Changes Between NPF and Revised NDP
	climate objectives. The investment priorities represent a decisive shift towards the achievement of a decarbonized society, demonstrating the Government's unequivocal commitment to securing a carbon neutral future.'	
NSO9 Sustainable Management of Water, Waste and other Environmental Resources 'Ireland has abundant natural and environmental resources such as our water sources that are critical to our environmental and economic wellbeing into the future. Conserving and enhancing the quality of these resources will also become more important in a crowded and competitive world as well as our capacity to create beneficial uses from products previously considered as waste, creating circular economic benefits.'	NSO9 Sustainable Management of Water and Other Environmental Resources The revised NDP does not fully replicate the explanatory text as set out under the NPF. However, it does comment (inter alia), as follows: 'In a Circular Economy, the inherent value of products, materials and our natural resources is maintained for as long as possible. Additionally, the NPF highlights the centrality of our sustainable water resources to the implementation of the NPF to underpin our environmental and economic well-being into the future which is against the backdrop of the significant deficits in water services capacity and quality reflecting historic underinvestment.'	The revised NDP omits the word 'waste' from NSO9 but otherwise maintains the objectives of NPF NSO9. The need for a circular economy is re-emphasised within the revised NDP.
NSO10 Access to Quality Childcare, Education and Health Services	NSO10 Access to Quality Childcare, Education and Health Services	The revised NDP maintains the objectives of NPF NSO10.
'Good access to a range of quality education and health services, relative to the scale of a region, city, town, neighbourhood or community is a defining characteristic of attractive, successful and competitive places. Compact, smart growth in urban areas and strong and stable rural communities will enable the enhanced and effective provision of a range of accessible services.'	The revised NDP does not fully replicate the explanatory text as set out under the NPF. However, it does comment (inter alia), as follows: 'Access to quality primary education, health services and childcare, relative to the scale of a region, city, town, neighbourhood or community is a defining characteristic of attractive, successful and competitive places.'	

In summary, it is considered that the revised NDP brings up-to-date, the explanatory text associated with the NSOs under the NPF. The enactment of the 2021 Climate Act has placed greater emphasis on tackling climate change and utilising government policy as a means to bring about a climate neutral society and economy. The Proposed Scheme will provide the infrastructure required to deliver sustainable public transport that will assist in the drive towards a carbon / climate neutral future for Ireland.

2.3.3.3 Department of Transport - Statement of Strategy 2021 - 2023

The Department of Transport (DoT) Statement of Strategy 2021 – 2023 (hereafter referred to as the Statement of Strategy) (DoT 2021a) sets out goals and a strategic approach which are designed to support continuing economic recovery, fiscal consolidation, job creation and social development. It notes that:

'Aligned with the National Planning Framework and the National Economic Plan we will maintain and develop high quality sustainable road, public transport and active travel networks to enable economic activity, essential services and social connections between and within our cities, regions and communities.'

The Statement of Strategy includes a commitment to 'support any necessary adaptation of our critical transport infrastructure and services in response to Ireland's changing climate.'

The Statement of Strategy mission is to 'deliver an accessible, efficient, safe and sustainable transport system that supports communities, households and businesses'.

The Statement of Strategy will provide the infrastructure necessary to support a high quality and sustainable road, public transport and active travel network along the route. It will contribute towards economic recovery through



enhanced connectivity by improving both bus and cycle infrastructure, allowing for greater modal choices. This supports the need for the Proposed Scheme.

2.3.3.4 National Planning Framework (NPF)

The ambition of the NPF (Government of Ireland 2018a) is to create a single vision and a shared set of goals for each community to shape the growth and development of Ireland by providing a framework up to the year 2040. These goals are expressed as NSOs, shared benefits which the NPF will deliver if implemented according to the objectives of the NPF. Some of the NPF NSOs relevant for the Proposed Scheme are set out in Table 2.4 with a corresponding statement on how the Proposed Scheme meets each respective NSO.

Table 2.4: NSOs of the NPF

NSO1 Compact Growth

'Carefully managing the sustainable growth of compact cities, towns and villages will add value and create more attractive places in which people can live and work. All our urban settlements contain many potential development areas, centrally located and frequently publicly owned, that are suitable and capable of re-use to provide housing, jobs, amenities and services, but which need a streamlined and co-ordinated approach to their development, with investment in enabling infrastructure and supporting amenities, to realise their potential. Activating these strategic areas and achieving effective density and consolidation, rather than more sprawl of urban development, is a top priority.'

NSO2 Enhanced Regional Accessibility

'A co-priority is to enhance accessibility between key urban centres of population and their regions. This means ensuring that all regions and urban areas in the country have a high degree of accessibility to Dublin, as well as to each other. Not every route has to look east and so accessibility and connectivity between places like Cork and Limerick, to give one example, and through the Atlantic Economic Corridor to Galway as well as access to the North-West is essential.'

NSO4 Sustainable Mobility

'In line with Ireland's Climate Change mitigation plan, we need to progressively electrify our mobility systems moving away from polluting and carbon intensive propulsion systems to new technologies such as electric vehicles and introduction of electric and hybrid traction systems for public transport fleets, such that by 2040 our cities and towns will enjoy a cleaner, quieter environment free of combustion engine driven transport systems.'

NSO5 A Strong Economy supported by Enterprise, Innovation and Skills

'This will depend on creating places that can foster enterprise and innovation and attract investment and talent. It can be achieved by building regional economic drivers and by supporting opportunities to diversify and strengthen the rural economy, to leverage the potential of places. Delivering this outcome will require the coordination of growth and place making with investment in world class infrastructure, including digital connectivity, and in skills and talent to support economic competitiveness and enterprise growth.'

NSO6 High-Quality International Connectivity

'This is crucial for overall international competitiveness and addressing opportunities and challenges from Brexit through investment in our ports and airports in line with sectoral priorities already defined through National Ports Policy and National

How the Proposed Scheme Meets the NSO Objective

The Proposed Scheme will facilitate the sustainable growth of Dublin through delivering transport infrastructure necessary to provide a bus network that works for a growing city. The Proposed Scheme is designed to provide a better, more reliable and more efficient bus service for everyone.

The Proposed Scheme will support the creation of an attractive, resilient, equitable public transport network better connecting communities and improving access to work, education and social activity.

The Proposed Scheme will bring greater accessibility to the City Centre and better connect communities and locations along its route for people to avail of housing, jobs, amenities and services.

The Proposed Scheme will support enhancing the capacity of a sustainable transport network, and as a consequence will help to achieve greater land use densities that will encourage compact growth in compliance with the objectives of NSO1.

NSO2 recognises the importance of accessibility to Dublin for all regions and urban areas in Ireland. Dublin is clearly a vital artery in Ireland's transport network and the Proposed Scheme, in enhancing links to regional bus, rail and roads infrastructure, meets the objectives of NSO2.

The Proposed Scheme will provide infrastructure to support a sustainable transport network that will facilitate a modal shift from private car usage to sustainable transport. It will reduce journey times and increase journey time reliability and increase the attractiveness of active travel and public transport for travel, which will in turn facilitate sustainable transport option alternatives to private car usage.

The Proposed Scheme will support integrated sustainable transport usage through infrastructure improvements for active travel (both walking and cycling), and the provision of enhanced bus priority measures for existing (both public and private) and all future services that will use the corridor.

The Proposed Scheme is a high-quality development that will provide the infrastructure required to facilitate sustainable transport options which will service transport needs of Dublin.

Accessibility to jobs and education that underpin the economy is of fundamental importance. The Proposed Scheme will bring enhanced access to housing, employment opportunities, education and social / amenity services for the communities along the route of the Proposed Scheme through supporting improved transport services.

The Proposed Scheme will provide the infrastructure required to facilitate enhanced sustainable transport into Dublin City Centre allowing greater accessibility to onward access to key international points of entry to Ireland in compliance with the objectives of NSO6.



NSO	How the Proposed Scheme Meets the NSO Objective
Aviation Policy and signature projects such as the second runway for Dublin Airport and the Port of Cork - Ringaskiddy Redevelopment.'	
NSO7 Enhanced Amenity and Heritage 'This will ensure that our cities, towns and villages are attractive and can offer a good quality of life. It will require investment in well-designed public realm, which includes public spaces, parks and streets, as well as recreational infrastructure. It also includes amenities in rural areas, such as national and forest parks, activity-based tourism and trails such as greenways, blueways and peatways. This is linked to and must integrate with our built, cultural and natural heritage, which has intrinsic value in defining the character of urban and rural areas and adding to their attractiveness and sense of place.'	The overall landscape and urban realm design strategy for the Proposed Scheme aims to create attractive, consistent, functional and accessible places for people alongside the core bus and cycle facilities. It aims to mitigate any adverse effects that the proposals may have on the streets, spaces, local areas and landscape through the use of appropriate design responses. In addition, opportunities have been sought to enhance the urban realm and landscape design where possible. Furthermore, built and natural heritage have been key considerations in the design of the Proposed Scheme in compliance with the objectives of NSO7.
NSO8 Transition to a Low Carbon and Climate Resilient Society 'The National Climate Policy Position establishes the national objective of achieving transition to a competitive, low carbon, climate-resilient and environmentally sustainable economy by 2050. This objective will shape investment choices over the coming decades in line with the National Mitigation Plan and the National Adaptation Framework. New energy systems and transmission grids will be necessary for a more distributed, renewables-focused energy generation system, harnessing both the considerable on-shore and off-shore potential from energy sources such as wind, wave and solar and connecting the richest sources of that energy to the major sources of demand.'	The Proposed Scheme comprises transport infrastructure that supports the delivery of an efficient, low carbon and climate resilient public transport service. The primary objective of the Proposed Scheme therefore, through the provision of necessary bus, cycle, and walking infrastructure enhancements, is the facilitation of modal shift from car dependency, and thereby contributing to an efficient, integrated transport system and a low carbon and climate resilient city in compliance with NSO8 The Proposed Scheme will provide the advantage of segregated cycling facilities where possible. These high-quality cycle tracks will be typically 2m in width, where feasible, offering a high level of service and help to reduce dependency on private car use for short journeys in compliance with the objectives of NSO8. Furthermore, all drainage structures for newly paved areas are designed with a minimum return period of no flooding in 1:30 years with a 20% climate change allowance.
NSO9 Sustainable Management of Water, Waste and other Environmental Resources 'Ireland has abundant natural and environmental resources such as our water sources that are critical to our environmental and economic wellbeing into the future. Conserving and enhancing the quality of these resources will also become more important in a crowded and competitive world as well as our capacity to create beneficial uses from products previously considered as waste, creating circular economic benefits.'	The Proposed Scheme has been designed to minimise the amount and extent of major construction works required, and therefore minimise the quantities of construction materials required. The Proposed Scheme has taken into consideration the objectives of a circular economy and aims to reuse materials, where possible. Consideration has been given to the sustainability of material being sourced for the construction of the Proposed Scheme. Insofar as is reasonably practicable, materials required for the construction of the Proposed Scheme will be sourced locally in order to reduce the amount of travelling required to transfer the material to the site. Construction materials will be managed on-site in such a way as to prevent over-ordering and waste. A Construction and Demolition Resource and Waste Management Plan (CDRWMP) will be developed by the appointed contractor. In regard to water during the Construction Phase, the EIAR includes details on guidance documents and control measures for site clearance, Construction Compounds, silty water runoff, storage of materials, working in-stream or in close proximity to watercourses, fuel storage, use of concrete and monitoring. Mitigation for the Operational Phase has been built into the design of the Proposed Scheme. The Proposed Scheme is compliant with the objectives of NSO9.
NSO10 Access to Quality Childcare, Education and Health Services 'Good access to a range of quality education and health services, relative to the scale of a region, city, town, neighbourhood or community is a defining characteristic of attractive, successful and competitive places. Compact, smart growth in urban areas and strong and stable rural communities will enable the enhanced and effective provision of a range of accessible services.'	The Proposed Scheme provides infrastructure to support the delivery of sustainable transport that will benefit the entire community in terms of greater accessibility, capacity and speed of service improvements. The infrastructure improvements are along key arterial routes which include many of Dublin's childcare, educational and health care services in compliance with the objectives of NSO10. These include: DCU, St. Michael's House Special Needs School, Scoil Chaitríona and Whitehall College of Further Education.

Specifically, in regard to the Dublin City and Metropolitan Area, the NPF states that:

'Dublin needs to accommodate a greater proportion of the growth it generates within its metropolitan boundaries and to offer improved housing choice, transport mobility and quality of life.' It further outlines that 'Dublin's continued performance is critical to Ireland's competitiveness. Improving the strategic



infrastructure required to sustain growth will be a key priority as part of the Metropolitan Area Strategic Plan (MASP), and will include enhanced airport and port access and capacity, expansion and improvement of the bus, DART and Luas/Metro networks...'

Under the heading 'Key future growth enablers for Dublin include', it highlights:

'The development of an improved bus-based system, with better orbital connectivity and integration with other transport networks' and 'Delivery of the metropolitan cycle network set out in the Greater Dublin Area Cycle Network Plan inclusive of key commuter routes and urban greenways on the canal, river and coastal corridors.'

The need for the Proposed Scheme is supported by the goals of the NPF by delivering infrastructure that will facilitate a high quality sustainable active travel and public transport network. In doing so, the Proposed Scheme will facilitate an accelerated shift and the urgent transition needed towards a lower carbon and climate-resilient society. The Proposed Scheme also includes localised urban realm improvements that will ensure a more attractive, liveable urban place for the local community living adjacent to the Proposed Scheme.

The Proposed Scheme supports the outcome of the NPF related to Compact Growth. The NPF describes how the careful management and sustained growth of compact cities, towns and villages will add value and create more attractive places in which people can live and work. A key NPF priority involves achieving effective density and consolidation, rather than more sprawl of urban development. One of the overall objectives of BusConnects is to enhance compact growth, regeneration opportunities and more effective use of land in Dublin, for present and future generation through the provision of safe and efficient sustainable transport networks. The Proposed Scheme supports this objective.

2.3.3.5 National Sustainable Mobility Policy

The National Sustainable Mobility Policy (DoT 2022) sets a framework for active travel and public transport to support the 51% reduction in greenhouse gas emissions by 2030. The vision for the policy is:

'To connect people and places with sustainable mobility that is safe, green, accessible and efficient.'

The National Sustainable Mobility Policy includes three key principles, as follows:

- 1. Safe and Green Mobility:
- 2. People Focused Mobility; and
- 3. Better Integrated Mobility.

The principles are supported by 10 'high level goals' and those considered relevant to the Proposed Scheme are set out further below.

The foreword of the policy document comments, as follows:

'Increased funding under the National Development Plan will allow us to improve and expand walking, cycling and public transport options across the country to enable access to education, health care, work, cultural and public life by sustainable modes of travel. This will include commencing delivery of BusConnects programmes in our five cities, DART+ and Metrolink in Dublin along with increased investment in the inter-urban and regional rail network.'

In regard to walking and cycling infrastructure, the 'Introduction' section states:

'The design of walking and cycling infrastructure, as well as areas in the vicinity of public transport services, are important safety factors. Well-designed, well-maintained, appropriately-lit, continuous and better integrated infrastructure can help people feel safe and encourage them to choose these options over the private car.....Expanding walking and cycling options to promote greater use of active travel can support our climate targets to reduce emissions as well as improving fitness levels and public health and reducing congestion and private car use. Diverting short car trips to active modes will have a particular benefit in reducing air pollution'



It further comments:

'There is a need to rebalance transport movement in metropolitan areas and other urban centres away from the private car and towards active travel and public transport. This will require a greater allocation of available road/street space to be given to sustainable mobility. In addition, a rebalancing of traffic light signalling at junctions to better facilitate walking, cycling and public transport is required. The overarching objective in urban centres should be to focus more on the movement of people rather than the movement of the private car.'

Under the heading 'Implementation, monitoring and review', it sets out that:

'The Leadership Group will report to the Minister for Transport on a quarterly basis and progress on implementation of the Policy will be overseen In order to measure progress'. It further outlines that part of the reporting will include (inter alia):

- 'Kilometres of active travel infrastructure developed annually; and
- Kilometres of bus lanes/bus priority developed annually.'

The National Sustainable Mobility Policy supports 'Safe and Green Mobility' by (inter alia):

'Expanding bus capacity and services through the BusConnects Programmes in the five cities of Cork, Dublin, Galway, Limerick and Waterford; improved town bus services; and the Connecting Ireland programme in rural areas'.

Under the heading 'Expand availability of sustainable mobility', it comments, as follows:

'Improving active travel infrastructure in both urban and rural areas together with improved and expanded public transport services across the country is needed to reduce car dependency. Increased investment in walking and cycling infrastructure will provide a safe and connected network to those who wish to travel by active means. Implementation of public transport projects such as (inter alia): BusConnects.'

Projects such as BusConnects are identified as key priorities to deliver an improved and expanded bus service. It sets out under Goal 3 'Expand availability of sustainable mobility in metropolitan areas' the following:

'BusConnects programmes comprise a number of different elements including the network redesign of bus services and the development of core bus corridors infrastructure, including segregated cycling facilities, on the busiest routes to make journeys'.

It also outlines that:

'Our bus system carries by far the greatest number of passengers across the public transport system and improvements to it are vital in the context of improving people's accessibility and increasing modal shift. Improved and expanded bus services and infrastructure are a key priority, and in the five metropolitan areas, these improvements and expansions will be delivered through BusConnects programmes in each.'

It also comments that:

'BusConnects will enhance the capacity and potential of the public transport system by increasing and replacing the bus fleets with low emission vehicles and introducing a new system of Next Generation Ticketing and cashless payments.'

Table 2.5 sets out how the Proposed Scheme meets the Principles and Goals of the National Sustainable Mobility Policy.



Table 2.5: National Sustainable Mobility Policy Principles and Goals

Principle	Goal	Goal	Proposed Scheme Response
Safe and Green Mobility	'Improve mobility safety.'	'Goal 1 aims to improve the safety of all mobility options including active travel, road and rail to prioritise the safety and security of those working on / travelling by sustainable mobility.'	The Proposed Scheme will generally include segregated cycling and enhanced at grade junctions improving overall safety along the corridor. Signage and road markings will be provided along the extents of the Proposed Scheme to clearly communicate information, regulatory and safety messages to the road users.
	'Decarbonise public Transport.'	'Goal 2 aims to reduce emissions by transitioning the bus, rail and small public service vehicle (SPSV) fleet across the country to low/zero emission vehicles in line with available technology. The actions under this goal are aligned with the actions in the Climate Action Plan 2021 to reduce emissions in the sustainable mobility sector.'	The Proposed Scheme aligns with the goal as it will make public transport and active travel a key component to the solution. The Proposed Scheme will comprise transport infrastructure that supports the delivery of an efficient, low carbon and climate resilient public transport service.
	'Expand availability of sustainable mobility in metropolitan areas.'	'Goal 3 aims to expand the capacity and availability of sustainable mobility in our five cities (Cork, Dublin, Galway, Limerick and Waterford). This will be done through improved walking, cycling, bus and rail infrastructure, improved transport interchange and expanded public transport services. Transformed active travel and bus infrastructure and services in all five cities is fundamental to achieving the targets of 500,000 additional daily active travel and public transport journeys and a 10% reduction in kilometres driven by fossil fuelled cars by 2030.'	The Proposed Scheme aligns with the goal as CBC Infrastructure Works is the NTA's programme to greatly improve bus services in the GDA, of which the Proposed Scheme is part. The Proposed Scheme will provide the advantage of segregated cycling facilities along the preferred route in both directions, where possible. These high-quality cycle lanes will help to reduce dependency on private car use for short journeys. The design of each junction has given priority to pedestrian, cycle and bus movements, where possible. Junctions have been designed to ensure a high level of comfort and priority for sustainable modes of travel (e.g. walking, cycling and public transport) by prioritising the space and time allocated to these modes within the operation of a junction. Along the Proposed Scheme route, improvements and enhancements will be made to footpaths, walkways and pedestrian crossings.
	'Expand availability of sustainable mobility in regional and rural areas.'	'Goal 4 aims to expand the capacity and availability of sustainable mobility in a regional and rural context. This will be done through the delivery of improved active travel infrastructure, expansion of regional bus and rail services and local bus networks, and improved connectivity between different transport modes.'	The Proposed Scheme aligns with the goal as it will expand the capacity of the public transport network within Dublin. The Proposed Scheme will also enhance interchanges between the various modes of public transport operating in Dublin City and its wider metropolitan area. The design has been developed with this in mind and, in so far as possible, is seeking to provide for improved existing or new interchange opportunities with other transport services.
	'Encourage people to choose sustainable mobility over the private car.'	'Goal 5 aims to encourage modal shift to more sustainable options across all ages through behavioural change and demand management measures.'	The Proposed Scheme will promote a modal shift from private car use to more sustainable forms of transport. It will enhance active travel networks and thus will encourage the use of these modes, reducing reliance on the private car.



Principle	Goal	Goal	Proposed Scheme Response
People Focused Mobility	'Take a whole of journey approach to mobility, promoting inclusive access for all.'	'Goal 6 aims to support a whole of journey approach from planning a journey to arriving at the final destination and make sustainable mobility accessible and affordable to everyone. A whole of journey approach is also supported under Goals 7 and 10 through implementing a universal design approach to the design of new and retrofitted infrastructure; adherence to the Design Manual for Urban Roads and Streets; and promoting integrated mobility through innovative technologies.'	The Proposed Scheme aligns with the goal as it has considered the Design Manual for Urban Roads and Streets (DoT, formerly known as Department of Transport, Tourism and Sport (DTTAS 2013)) and the National Cycle Manual (NTA 2011). In addition, a disability audit has been undertaken for the Proposed Scheme and has informed the design thereby promoting access for all.
	'Design infrastructure according to Universal Design Principles and the Hierarchy of Road Users model.'	'Goal 7 aims to support enhanced permeability and ensure that the universal design principle and Hierarchy of Road Users model is used to inform future investment decisions to reduce inequalities, support a whole of journey approach, and prioritise sustainable mobility.'	The Proposed Scheme aligns with the goal as Chapter 6 (Traffic & Transport) has considered the Permeability Best Practice Guide (NTA 2015b) as part of the Proposed Scheme.
	'Promote sustainable mobility through research and citizen engagement.'	'Goal 8 aims to improve research and citizen engagement around sustainable mobility and collaboration with other government departments, agencies and stakeholders in delivering the Policy.'	A consultation exercise has been undertaken and has helped to inform the design and layout of the Proposed Scheme. The NTA is also working in partnership with various government departments and third parties to deliver a high quality sustainable transport scheme for Dublin.
Better Integrated Mobility	'Better integrate land use and transport planning at all levels.'	'Goal 9 aims to support compact growth and transport – oriented development through better integrated land use and transport planning.'	The Proposed Scheme will enhance the capacity of sustainable transport infrastructure as well as the efficiency of Dublin's road network. The enhanced sustainable transport provision along the scheme corridor can help to achieve greater land use densities that will promote compact sustainable growth.
	'Promote smart and integrated mobility through innovative technologies and development of appropriate regulation.'	'Goal 10 aims to make the use of sustainable mobility and the interchange between different modes easier through investment in smart digital solutions. Alongside better integrated land use and transport planning, technological advances in transport can enable people to move seamlessly from one mode to another and support a whole of journey approach.'	The Proposed Scheme aligns with the goal as it will enhance interchanges between the various modes of public transport operating in Dublin City and its wider metropolitan area, both now and in the future.

The Proposed Scheme is supported by the National Sustainable Mobility Policy. The Proposed Scheme as part of the BusConnects Programme is identified as a key project to help deliver Irelands climate commitments and reduction of greenhouse gas emissions from the transport sector. The implementation of the Proposed Scheme will contribute to modal shift towards sustainable transport options, it will expand, enhance and connect to pedestrian and cycle networks.

2.3.3.6 Smarter Travel – A Sustainable Transport Future: A New Transport Policy for Ireland 2009 – 2020

Smarter Travel - A Sustainable Transport Future: A New Transport Policy for Ireland 2009 – 2020 (hereafter referred to as Smarter Travel) (Department of Transport, Tourism and Sport (DTTAS 2009a)) is the National planning policy document to deliver an integrated transport policy for Ireland as supported by Government. A SEA, Natura Impact Statement (NIS) and Appropriate Assessment (AA) were produced as part of Smarter Travel.

Smarter Travel sets out a series of actions and measures covering infrastructural and policy elements to promote and encourage the vision of a sustainable travel and transport system for the period 2009 to 2020. The Smarter Travel policy also provides funding over its lifetime to provide information and improve facilities for cyclists, walkers, and public transport users.



The vision presented in Smarter Travel is summarised by five key goals:

- 'Improve quality of life and accessibility to transport for all and, in particular, for people with reduced mobility and those who may experience isolation due to lack of transport';
- 'Improve economic competitiveness through maximising the efficiency of the transport system and alleviating congestion and infrastructural bottlenecks';
- 'Minimise the negative impacts of transport on the local and global environment through reducing localised air pollutants and greenhouse gas emissions';
- 'Reduce overall travel demand and commuting distances travelled by the private car'; and
- 'Improve security of energy supply by reducing dependency on imported fossil fuels'.

In regard to public transport it sets out that:

'We estimate that by 2020 we will need to provide public transport to meet the needs of an additional 90,000 commuters on top of the 140,000 likely to be catered for by Transport 21. The bus will be at the heart of moving these additional people.'

It further comments that:

'Bus use is particularly important for those without access to a car, the young, older people and people with mobility issues. If we are to encourage the use of public transport in Ireland, the availability of a safe, accessible, integrated and reliable service for 18+ hours of the day is essential in any attempts to increase patronage and gain more users.'

Table 2.6 sets out how the Proposed Scheme meets the key goals of Smarter Travel.

Table 2.6: Key Goals of Smarter Travel

Key Goals	How the Proposed Scheme Meets the Key Goals of Smarter Travel
'Improve quality of life and accessibility to transport for all and, in particular, for people with reduced mobility and those who may experience isolation due to lack of transport'	More bus shelters, seating, accessible footways and bus infrastructure will be provided to make the bus transit experience more accessible for users of all abilities and ages.
	Provision and enhancement of cycling facilities along the Proposed Scheme, creating routes that are safe, accessible and attractive for people of all abilities and ages.
'Improve economic competitiveness through maximising the efficiency of the transport system and alleviating congestion and infrastructural bottlenecks'	Accessibility to jobs and education that underpin the economy is of fundamental importance. The Proposed Scheme will bring enhanced access options to Dublin's employment and educational centres by improving bus speeds, reliability and punctuality through the provision of bus lanes and other measures.
'Minimise the negative impacts of transport on the local and global environment through reducing localised air pollutants and greenhouse gas emissions'	The Proposed Scheme comprises transport infrastructure that supports the delivery of an efficient, low carbon and climate resilient public transport service.
	The EIAR has been carried out according to best practice and guidelines relating to climate and greenhouse gas emissions, and in the context of similar large-scale transport infrastructural projects.
	Following the application of mitigation measures, it is expected that there will be a negative, significant and short-term residual impact on climate as a result of the Construction Phase of the Proposed Scheme.
	The operational traffic greenhouse gas emissions associated with the Operational Phase of the Proposed Scheme are predicted to be neutral and permanent. In addition, the Proposed Scheme will improve the modal share for public transport and lower greenhouse gases. Thus, the residual Operational Phase traffic impact of the Proposed Scheme will be neutral and permanent.
'Reduce overall travel demand and commuting distances travelled by the private car'	The Proposed Scheme aligns with the goal as it will promote modal shift from private car to more sustainable forms of transport. It will enhance active travel networks, and thus, will encourage the use of these modes, reducing reliance on the private car
'Improve security of energy supply by reducing dependency on imported fossil fuels'	The Proposed Scheme aligns with the goal as it will provide the infrastructure necessary to facilitate sustainable transport.



The need for the Proposed Scheme is supported by Smarter Travel in relation to public transport in that it is recognised that a safe, accessible service is essential to increase patronage. The Proposed Scheme will maximise the efficiency of the transport network through the integration of cycling and public transport modes and will support the provision of sustainable transport alternatives to reliance on car-based journeys.

2.3.3.7 The National Cycle Policy Framework (2009 - 2020)

The National Cycle Policy Framework (2009 - 2020) (hereafter referred to as the NCPF) (DTTAS 2009b) is Ireland's cycling policy framework. The vision is to create a strong cycling culture in Ireland, stating that 'Cycling will be a normal way to get about, especially for short trips'. The NCPF outlines 19 specific objectives, so that by the year 2020, 10% of all journeys made were intended to be by bike. This policy framework outlines a number of interventions to make cycling easier and safer.

The interventions specific to the Proposed Scheme are set out in Table 2.7.

Table 2.7: NCPF Interventions and Objectives

Interventions and Objectives	How the Proposed Scheme meets the Interventions and Objectives
'We will pay special attention to integrating cycling and public transport (PT). As commuting distances are lengthening, the importance of combining the bicycle with the bus, tram or train grows. We will provide state-of-the-art cycling parking at all appropriate PT interchanges and stops.	The Proposed Scheme aligns with the objective as it will enhance the interchange between the various modes of public transport operating in the city and wider metropolitan area, both now and in the future. Bus infrastructure as well as cycle and pedestrian infrastructure will largely run in parallel proximate to each other which improves the potential for interchange between the modes. Furthermore, bus stops will include bike parking where possible to encourage integration between modes.
Objective 2: 'Ensure that the urban road infrastructure is designed/retrofitted so as to be cyclist-friendly and that traffic management measures are also cyclist friendly'	The design of each junction has given priority to pedestrian, cycle and bus movements. Junctions have been designed to ensure a high level of comfort and priority for sustainable modes of travel (e.g. walking, cycling and public transport) by prioritising the space and time allocated to these modes within the operation of a junction.
Objective 8: 'Ensure proper integration between cycling and public transport' will assist in increasing the uptake in cycling across the region.'	The Proposed Scheme aligns with the objective as it will provide improved travel times, and combined with increased services, which will promote an efficient, reliable and frequent public transport service as well as providing the advantage of segregated cycling facilities along the Proposed Scheme in both directions. Also, as set out above, bus stops will include bike parking where possible to encourage / facilitate interchange between modes.

The NTA's Canal Cordon Count measures the number of trips into Dublin City Centre on a typical morning in November of each year. Data is collected for all common modes of transport including walking and cycling. Transport Trends 2020 (DoT 2021b) states that data for 2019 shows an increase in the number of cyclists recorded entering the City to 13,131 which is up from 12,227 in 2018. It should be noted that the 2019 data represents the last Canal Cordon Count dataset prior to the effects of the COVID-19 pandemic on travel patterns and volumes entering Dublin City Centre. The need for the Proposed Scheme is supported by the objectives set out in the NCPF through the provision of safe cycling infrastructure, segregated from general traffic, wherever practicable.

The need for the Proposed Scheme is supported by the objectives set in the NCPF through the provision of safe cycling infrastructure segregated from general traffic, wherever practicable. In addition, the Proposed Scheme will provide bike parking adjacent to bus stops to encourage interchange between bus and cycle modes in accordance with the objectives of the NCPF.

2.3.3.8 Road Safety Strategy 2021 - 2030

The Road Safety Strategy 2021 - 2030 (hereafter referred to as the Road Safety Strategy) (Road Safety Authority (RSA 2021)), works towards achieving 'Vision Zero' which is to achieve the long-term goal of eliminating deaths and serious injuries in road traffic collisions by 2050. The Road Safety Strategy 'involves the promotion of the safer modes (e.g., public transport, such as bus and rail travel), and the promotion and provision of safe road environments for otherwise healthy, active modes. This includes walking and cycling, where the risks of death and serious injury in the event of a collision are higher than for protected in-vehicle road users.'



The Road Safety Strategy acknowledges that:

'The promotion and increased uptake of public transport can greatly contribute to fatality and serious injury reductions over the course of the 2021-2023 strategy'. It continues 'The substantial societal benefits of increased active travel (i.e. walking or cycling) must also be acknowledged in light of Ireland's climate objectives, including reduced emissions, traffic congestion and noise pollution, and increased physical activity and its related health benefits.'

The Proposed Scheme will provide the infrastructure necessary to facilitate a public transport network which the Road Safety Strategy acknowledges is a 'safer mode' of travel.

It will contribute to improved road safety through improvement works at junctions and upgrades to the pedestrian and cycling infrastructure along the route. The Proposed Scheme will provide for significant additional segregation between active travel users and the public road to help enhance safety.

2.3.3.9 Climate Action and Low Carbon Development (Amendment) Act 2021

The 2021 Climate Act sets out the central objective relating to emission reductions. It legally binds Ireland to have net-zero emissions no later than 2050 and to a 51% reduction in emissions by the end of the decade (2030), against a base of 2018 emissions. The 2021 Climate Act sets out the following:

'The first two carbon budgets proposed by the Advisory Council shall provide for a reduction in greenhouse gas emissions such that the total amount of annual greenhouse gas emissions in the year ending on 31 December 2030 is 51 per cent less than the annual greenhouse gas emissions reported for the year ending on 31 December 2018, as set out in the national greenhouse gas emissions inventory prepared by the Agency.'

The implementation of the Proposed Scheme will deliver transport infrastructure required to support a significant shift towards sustainable transport options that will in turn support the targets set out in the 2021 Climate Act. This supports the need for the Proposed Scheme.

2.3.3.10 Climate Action Plan 2021

The Climate Action Plan 2021 (Government of Ireland 2021b) sets out at a National level how Ireland is to halve its emissions by 2030 (51% reduction) and reach net zero no later than 2050. The Climate Action Plan 2021 is a road map to delivering Ireland's climate ambition. There are 475 actions identified that extend to all sectors of the economy aiming to transform Ireland into a low carbon nation over the next three decades.

In regard to modal shift, the Climate Action Plan 2021 sets out that:

'The proposed pathway in transport is focused on accelerating the electrification of road transport, the use of biofuels, and a **modal shift** to transport modes with lower energy consumption (e.g. public and active transport)' (emphasis added).

Promoting more sustainable travel modes is seen as critical for climate policy. It offers an opportunity to 'improve our health, boost the quality of our lives, meet the need of our growing urban centres and connects our rural, urban and suburban communities'.

The key targets to meet the emissions reduction include:

- 'Provide for an additional 500,000 daily public transport and active travel journeys';
- 'Develop the required infrastructural, regulatory, engagement, planning, innovation and financial supports for improved system, travel, vehicle and demand efficiencies'; and
- 'Reduce ICE [Internal Combustion Engine] kilometres by c. 10% compared to present day levels'.

ICE reduction measures include:

- 'Reallocating road space from the private car to prioritise walking, cycling and public transport';
- 'Enhancing permeability for active travel'; and



'Delivering safer walking and cycling routes to encourage greater uptake of active transport.'

BusConnects is referenced as a major transport project that will help to deliver the 500,000 additional sustainable journeys. A key goal of the Climate Action Plan 2021 is to provide citizens with reliable and realistic sustainable transport options. The Climate Action Plan 2021 further states:

'The new approach to public transport will be based on a vision of an integrated public transport network, enabling short, medium and long distance trips for people in every part of Ireland. This will mean increasing the frequency of existing rail and bus services and expanding the road network through the Connecting Ireland approach.'

Table 2.8 describes the actions and how the Proposed Scheme meets the specific action.

Table 2.8: Climate Action Plan 2021 Transport Actions

Action Number	Action	How the Proposed Scheme Meets the Action
225	'Continue the improvement and expansion of the Active Travel and Greenway Network'	The Proposed Scheme will promote active travel through the provision of enhanced cycle and pedestrian infrastructure.
227	'Construct an additional 1,000km of cycling and walking infrastructure'	The Proposed Scheme aligns with the action as it will provide segregated cycling facilities along the Proposed Scheme in both directions.
228	'Encourage an increased level of modal shift towards Active travel (walking and cycling) and away from private car use'	The Proposed Scheme will provide the infrastructure required to promote modal shift from private car to more sustainable forms of transport and increased bus priority which are key actions in the Climate Action Plan 2021.
233	'Commence delivery of BusConnects Network Redesign Dublin'	The BusConnects Dublin Programme is the NTA's programme to greatly improve bus services in the GDA, of which the Proposed Scheme is part.
235	'Commence delivery of BusConnects Core Bus Corridor Infrastructure Works'	The BusConnects Dublin Programme is the NTA's programme to greatly improve bus services in the GDA, of which the Proposed Scheme is part.
256	'Deliver sustainable bus priority measures on the National Road Network'	The Proposed Scheme will provide the infrastructure required to increase bus priority which is a key action of the Climate Action Plan 2021. The Proposed Scheme will include the provision of enhanced bus priority measures for existing (both public and private) and all future services who will use the corridor.

The implementation of the Proposed Scheme will deliver the transport infrastructure required to support sustainable transport options that will in turn support the key actions set out in the Climate Action Plan 2021. The Proposed Scheme will expand, enhance and connect to pedestrian and cycle networks and will assist in facilitating the delivery of modal shift.

BusConnects will support the delivery of an efficient low carbon and climate resilient public transport service, contributing to emission reduction target achievement. BusConnects will contribute to Ireland's journey to a low carbon / carbon neutral, energy efficient and reliable transport system which aligns with Government net zero policy commitments and will enable customers to make sustainable choices.

Acknowledging that various policy initiatives are required to deliver national targets that are aligned to the Paris Agreement, BusConnects can facilitate services that are beneficial to communities. While mandated reductions are not required at an individual scheme level, carbon must be invested wisely. Chapter 8 (Climate) contains an assessment of the greenhouse gas emissions associated with the Proposed Scheme.

2.3.3.11 Programme for Government – Our Shared Future 2020

The Programme for Government – Our Shared Future 2020 (hereafter referred to as the Programme for Government) (Government of Ireland 2020) sets out the Government's plan for the next five years. It sets out to, 'Develop and implement existing strategies for our cities such as 'the greater Dublin Area Transport Strategy'. The key objectives of the programme include:

 'Address pinch points for buses and expand priority signalling for buses and Real Time Passenger Information'; and



 'Give greater priority to bus services by expanding Quality Bus Corridors and consider the introduction of Bus Rapid Transit Services.'

Specifically, in regard to BusConnects, the Programme for Government states it will also 'prioritise plans for the delivery of...BusConnects in Dublin'.

The BusConnects Programme, with the Proposed Scheme forming an important part, continues to be identified as a key project to help deliver Ireland's long-term growth aspirations and climate commitments. The need for the Proposed Scheme supports the delivery as part of the Programme for Government and fully complies with the key objectives of the same.

2.3.3.12 Building on Recovery: Infrastructure and Capital Investment 2016 – 2021

The Building on Recovery: Infrastructure and Capital Investment Plan (hereafter referred to as the Capital Plan) (Department of Public Expenditure and Reform 2015) was published by the Department of Public Expenditure and Reform in September 2015. It presented the findings of a Government-wide review of infrastructure and capital investment policy and outlined the Government's commitment to ensuring that the country's stock of infrastructure is capable of facilitating economic growth.

This Capital Plan identifies the need to improve public transport facilities, noting:

'It is therefore essential that road, rail and public transport networks are developed and maintained to the standard required to ensure the safe and efficient movement of people and freight. In addition, getting people out of cars and onto public transport has a key role to play in reducing Ireland's carbon emissions, by providing a viable, less polluting alternative to car and road transport for many journeys.'

The transport capital allocation in this Capital Plan is largely framed by the recommendations and priorities set out in the Our Transport Future – A Strategic Framework for Investment in Land Transport, which centres on:

- Maintaining and renewing the strategically important elements of the existing land transport system;
- Addressing urban congestion; and
- Maximising the contribution of land transport networks to our national development.

The Capital Plan incorporates the following key objectives relevant to this Proposed Scheme:

• €3.6 billion of Public Transport Investment including further upgrading of Quality Bus Corridors.

The need for the Proposed Scheme is supported by these recommendations, priorities and objectives as set out in Our Transport Future – A Strategic Framework for Investment in Land Transport (DTTAS 2015), and the Capital Plan. The Proposed Scheme is a significant investment in the improvement of public transport facilities including bus, cycle and pedestrian network enhancements and extensions.

2.3.3.13 The Sustainable Development Goals National Implementation Plan 2018 – 2020

As set out in Section 2.3.1.1, the UN's 2030 Agenda aims to deliver a more sustainable, prosperous, and peaceful future for the entire world. The Sustainable Development Goals National Implementation Plan 2018 - 2020 (hereafter referred to as the SDG National Implementation Plan) (Government of Ireland 2018c) is in direct response to the 2030 Agenda and provides a whole-of-government approach to implement the 17 SDGs.

The SDG National Implementation Plan also sets out 19 specific actions to implement over the duration of this first SDG National Implementation Plan. Goals 9 and 11 are particularly relevant to the Proposed Scheme. These are set out in Table 2.9.



Table 2.9: SDGs and Targets Aligned with the Proposed Scheme

Goal 9: Build resilien	Goal 9: Build resilient infrastructure, promote inclusive and sustainable industrialization and foster innovation		
Target 9.1	Develop quality, reliable, sustainable, and resilient infrastructure, including regional and trans-border infrastructure, to support economic development and human wellbeing, with a focus on affordable and equitable access for all.		
Goal 11: Make cities and human settlements inclusive, safe, resilient, and sustainable			
Target 11.2	By 2030, provide access to safe, affordable, accessible, and sustainable transport systems for all, improving road safety, notably by expanding public transport, with special attention to the needs of those in vulnerable situations, women, children, persons with disabilities and older persons.		

The need for the Proposed Scheme is supported by the goals and targets set out in the SDG National Implementation Plan as it provides infrastructure that will support sustainable transport and will improve the safety of road users through the segregation of road vehicles and active travel modes.

2.3.3.14 Investing in Our Transport Future – A Strategic Framework for Investment in Land Transport (2015)

Investing in Our Transport Future – Strategic Investment Framework for Land Transport (hereafter referred to as SFILT) (DTTAS 2015) sets out the priorities to guide the allocation of future investment to develop and manage Ireland's transport network. It establishes:

- 'High level priorities for future investment in land transport; and
- Key principles, reflective of those priorities, to which transport investment proposals will be required to adhere'.

Addressing urban congestion and maximising the contribution of land transport networks to national development are key priorities of the SFILT measures, including:

- 'Improved and expanded public transport capacity';
- 'Improved and expanded walking and cycling infrastructure'; and
- 'Support identified national and regional spatial planning priorities'.

The key principles for land transport investment proposals are:

- 'The foremost priority for land transport funding should be the maintenance and renewal of identified strategically important elements of the existing land transport system, so as to protect earlier investment and maintain essential functioning';
- 'The second key priority for future investment involves measures to address current and future urban congestion including, in particular, improved public transport and additional transport capacity, better and additional walking and cycling infrastructure, improving efficiency and increased use of Intelligent Transport Systems'; and
- 'To receive funding, transport projects must be implemented in conjunction with the implementation of supportive national and regional spatial planning policies, along with other demand management measures where appropriate'.

The SFILT states that the overall outcomes of transport investment, as governed by these principles, should maintain and improve the quality of life of citizens and be consistent with environmental, climate and biodiversity objectives, imperatives and obligations, including those arising from Council Directive 92/43/EEC of 21 May 1992 on the conservation of natural habitats and of wild fauna and flora (the Habitats Directive).

The need for the Proposed Scheme is supported by the 'priorities' set out by the SFILT, as the infrastructure will support the improvement and expansion of public transport capacity and provide significantly improved facilities for active travel. The Proposed Scheme will improve the efficiency of public transport and encourage mode shift through delivering journey time savings and reliability on the corridor.

2.3.3.15 National Investment Framework for Transport in Ireland

The DoT has finalised the transport framework, the National Investment Framework for Transport in Ireland (hereafter referred to as NIFTI) (DoT 2021c) to ensure alignment with the policies of the NPF (Government of



Ireland 2018a). NIFTI sets out the DoT's strategy for the development and management of Ireland's land transport network (roads, public transport, walking and cycling) over the next two decades. The NPF and its projections around population and settlement patterns are central to the development of NIFTI. The purpose of NIFTI is to enable the delivery of Project Ireland 2040 and the 10 NSOs by guiding the appropriate investment in Ireland's roads, active travel and public transport infrastructure.

To invest sustainably, NIFTI establishes hierarchies which prioritise environmentally sustainable and proportional solutions to a given transport need or opportunity. In combination, it is intended that these hierarchies will ensure that we tackle the right problems with the right solutions.

NIFTI sets out the types of positive outcomes transport investment can deliver, including:

- Delivering clean, low carbon and environmentally sustainable mobility;
- Supporting successful places and vibrant communities;
- Facilitating safe, accessible, reliable and efficient travel on the network; and
- Promoting a strong and balanced economy.

NIFTI was published by the DoT on 21 December 2021, which includes investment hierarchies that ensure strategic alignment of future transport investment and to support the NPF. The investment priorities are based on two hierarchies; Modal and Intervention which are set out below:

Modal Hierarchy

The NIFTI Modal Hierarchy is:

- 1. Active Travel;
- 2. Public Transport; and
- 3. Private Vehicles.

NIFTI states that future transport planning will prioritise sustainable modes and:

'.....sets out a hierarchy of travel modes to be accommodated and encouraged when investments and other interventions are made. Sustainable modes, starting with active travel and then public transport, will be encouraged over less sustainable modes such as the private car.

Active travel is the most sustainable mode of travel. Increasing the share of active travel can reduce the carbon footprint of the transport sector, improve air quality, reduce urban congestion, and bring about positive health impacts as a result of increased physical activity. The attractiveness of this mode is dependent on infrastructure — for example, dedicated footpaths, segregated cycle lanes and the quality and priority of road crossing points all impact upon the number of people engaging in active travel.

Intervention Hierarchy

The NIFTI Intervention Hierarchy is:

- 1. Maintain;
- 2. Optimise;
- 3. Improve; and
- 4. New.

NIFTI states that:

'To support the delivery of the NPF, and to make best use of our existing assets, a hierarchy of these intervention types will be applied. Maintaining the existing transport network will be given first priority, followed by maximising the value of the network through optimising its use. Infrastructural investments will only be considered after these two categories have been assessed as inappropriate for the identified problem, with upgrades to existing infrastructure to be considered before new infrastructure.'

Decarbonising the transport sector is a key priority for reaching Ireland's climate change targets. NIFTI supports sustainable mobility and encourages active travel and public transport. It supports projects that will reduce urban



congestion, particularly those that include new sustainable mobility infrastructure and optimises the existing infrastructure to prioritise sustainable transport modes.

The need for the Proposed Scheme is supported by NIFTI, as it will facilitate accessible and reliable public transport. It supports sustainable transport modes including active travel modes. NIFTI recognises that active travel is the most sustainable mode of travel and acknowledges that the attractiveness of this mode is dependent on infrastructure, for example, dedicated footpaths, segregated cycle tracks and the quality and priority of road crossing points all impact upon the number of people engaging in active travel. The Proposed Scheme will provide improved infrastructure for active travel modes.

2.3.4 Regional Policy

2.3.4.1 Transport Strategy for the Greater Dublin Area 2016 - 2035

The GDA Transport Strategy (NTA 2016a) has been prepared in accordance with Section 12 of Number 15 of 2008 - Dublin Transport Authority Act 2008 (as amended) and was approved in April 2016 by the then Minister for Transport, Tourism and Sport. The GDA Transport Strategy is an essential component for the orderly development of the GDA over the next 20 years. The purpose and primary objective of the GDA Transport Strategy is 'to contribute to the economic, social and cultural progress of the Greater Dublin Area by providing for the efficient, effective and sustainable movement of people and goods'.

The GDA Transport Strategy sets out the necessary transport provision, for the period up to 2035, to achieve the above objective for the region.

As part of the GDA Transport Strategy, the Core Bus Network is to be developed to achieve a continuous priority for bus movement on sections of the Core Bus Network within the Metropolitan Area. This is to be achieved through enhanced bus lane provision, the removal of delays along the routes and to enable the bus to provide a faster mode of transport than the private car along these routes.

The GDA Transport Strategy highlights Core Radial Bus Networks under the heading 'Bus Infrastructure' and sets out that:

'In order to ensure an efficient, reliable, and effective bus system, it is intended, as part of the Strategy, to develop the Core Bus Network to achieve, as far as practicable, continuous priority for bus movement on the portions of the Core Bus Network within the Metropolitan Area. This will mean enhanced bus lane provision on these corridors, removing current delays on the bus network in the relevant locations and enabling the bus to provide a faster alternative to car traffic along these routes, making bus transport a more attractive alternative for road users. It will also make the overall bus system more efficient, as faster bus journeys means that more people can be moved with the same level of vehicle and driver resources.'

Section 5.6 of the GDA Transport Strategy sets out cycle policy in the region. The routes identified in the GDA Transport Strategy are those established in the GDACNP (NTA 2013).

The provisions of the GDA Transport Strategy (including bus-based transport modes), were evaluated for potential significant effects, and measures were integrated into the GDA Transport Strategy on foot of SEA recommendations in order to ensure that potential adverse effects were mitigated.

The need for the Proposed Scheme is supported by the GDA Transport Strategy in so far as it will provide infrastructure required to facilitate 'a continuous priority for bus movement on sections of the Core Bus network within the Metropolitan area.' The Proposed Scheme will realise the objectives of the GDA Transport Strategy by providing the enhanced bus lanes, removing 'bottlenecks' and making the bus a faster option to commuters than car-based transport.

The Draft Greater Dublin Area Transport Strategy 2022 - 2042 (NTA 2021a) has now been published for consultation and this is reviewed in Section 2.3.4.3.



2.3.4.2 Greater Dublin Area Transport Strategy Integrated Implementation Plan 2019 – 2024

The NTA is required to prepare a series of 'Integrated Implementation Plans' (for the GDA Transport Strategy (NTA 2016a)) under Section 13(1) of Number 15 of 2008 - Dublin Transport Authority Act 2008 (as amended). These plans set out the transport planning investment priorities over a six-year period. The most recent Integrated Implementation Plan 2019 – 2024 (hereafter referred to as the 2019 Implementation Plan) (NTA 2019c) was published in December 2019. A SEA and Appropriate Assessment (AA) were carried out as part of the Implementation Plan process.

An Integrated Implementation Plan is required to comprise among other things:

- 'An infrastructure investment programme, identifying the key objectives and outputs to be pursued by the Authority over the period of the Plan'; and
- 'The actions to be taken by the Authority to ensure the effective integration of public transport infrastructure over the period of the Plan'.

The 2019 Implementation Plan was prepared to be aligned with the Government's review on capital spending. As such, the 2019 Implementation Plan identifies the key objectives and outputs to be followed by the NTA within the corresponding period of the NDP (Government of Ireland 2018b) and the actions to be taken to ensure effective integration of public transport infrastructure. The key objectives of the 2019 Implementation Plan include to:

- 'Provide a well-designed and effective bus network that optimises routes and services to meet passenger demand';
- 'Ensure the efficient use of available resources in delivering bus services';
- 'Seek to reduce overall journey times and improve the reliability of bus services';
- 'Improve service patterns by enhancing services in off-peak periods, in the evenings, and at weekends. 24-hour bus services will be introduced on key cross-city corridors in Dublin';
- 'Develop greater interchange with other transport modes';
- 'Provide an attractive, comfortable, clean, accessible and modern bus fleet';
- 'Improve the environmental performance of the bus fleet'; and
- 'Building a network of new bus corridors on the busiest bus routes to make bus journeys faster, predictable, and reliable'.'

The 2019 Implementation Plan also sets out under the heading 'Strategic Framework for Investment in Land Transport' that:

'it is not just the bus system that will be transformed under BusConnects Dublin. The same corridors that are important for buses are also the main cycling routes in the city. BusConnects Dublin will see safe cycling facilities provided along each corridor, segregated as far as practicable from other traffic. The cycling infrastructure delivered under this programme will form the core of the regions cycling network and deliver a radical step change in cycling facilities.'

The background to the 2019 Implementation Plan was Ireland's emergence from the severe economic recession experienced for a period from 2008 onwards. The 2019 Implementation Plan acknowledged the strong growth in the economy in the years leading up to 2019, with more people at work and the number of visitors to the country at record levels. However, alongside the recovery, there were growing challenges identified, with traffic and transport among the key issues facing the Dublin region.

Congestion was identified in the 2019 Implementation Plan as being one of the most significant challenges facing the State, and therefore to plan for significant population growth, and associated economic, social, cultural and recreational activity, it is necessary to provide a transport system that not only addresses this challenge but supports and fosters further sustainable development.

The 2019 Implementation Plan recognised the significance of the need for action to reduce the use of fossil fuels and diminish the generation of greenhouse gases. Transport, as a major producer of greenhouse gases, requires transformation to contribute to the achievement of these objectives.



The NTA therefore seeks to ensure primacy for transport options which provide for unit reductions in carbon emissions. This can most effectively be done by improving public transport, walking and cycling infrastructure that can lead to reduced car use dependence in circumstances where alternative options are available.

The overall findings of the SEA of the 2019 Implementation Plan, included that the 2019 Implementation Plan will facilitate a mode shift away from the private car to public transport, walking and cycling and associated positive effects.

It is an objective of the 2019 Implementation Plan to build on the work already achieved in the GDA with respect to catering for greater bus movement. The intention set out in the 2019 Implementation Plan is to progress the development of the Core Bus Corridors (the CBC Infrastructure Works) to achieve, as far as practicable, continuous priority for bus movement.

The need for the Proposed Scheme is supported by the 2019 Implementation Plan's stated aim to 'overhaul the current bus system in the Dublin region by [inter alia]:

• Building a network of new bus corridors on the busiest bus routes to make bus journeys faster, predictable, and reliable'.

The Proposed Scheme will provide the infrastructure necessary to deliver the transformational change of the current bus network required to meet objectives, such as, greater efficiency, a reduction in journey times and to improve environmental performance. The Proposed Scheme design has been developed by the NTA and takes account of policy objectives in the 2019 Implementation Plan. This supports the need for the Proposed Scheme.

2.3.4.3 Draft Greater Dublin Area Transport Strategy 2022 - 2042

The Draft Transport Strategy for the Greater Dublin Area 2022 - 2042 (NTA 2021a) (hereafter referred to as the Draft GDA Transport Strategy) was published for consultation on 9 November 2021 and has been prepared in accordance with Section 12 of Number 15 of 2008 - Dublin Transport Authority Act 2008 (as amended). It will replace the previous GDA Transport Strategy (NTA 2016a). Under Number 15 of 2008 - Dublin Transport Authority Act 2008 (as amended), the NTA must review its Transport Strategy every six years. The Draft GDA Transport Strategy is considered to be an essential component for the orderly development of the GDA for the next 20 years. The overall aim of the Draft GDA Transport Strategy is 'To provide a sustainable, accessible and effective transport system for the Greater Dublin Area which meets the region's climate change requirements, serves the needs of urban and rural communities, and supports economic growth.' A key focus of the Draft GDA Transport Strategy is to enable increased use of other transport modes to meet environmental, economic and social objectives related to emissions, congestion and car dependency.

The Transport Objective is:

'To deliver a high quality, equitable and accessible transport system, which caters for the needs of all members of society.'

The Draft GDA Transport Strategy sets out the necessary transport provision, for the period up to 2042, to achieve the above objective for the region.

The Draft GDA Transport Strategy considers that due to the dispersed nature of development in the GDA the bus system represents the most suitable public transport solution across much of the region.

The Draft GDA Transport Strategy comments that the NTA in recent years have introduced a 'step change in the quality of the overall bus system' through different programmes one of which being BusConnects. The main objective of these programmes is increasing the share of people using public transport. The Draft GDA Transport Strategy further comments:

'Subject to obtaining statutory planning approvals, the NTA will proceed to construct these key bus arteries within the Dublin area. They will facilitate faster and more reliable bus journeys on the busiest bus corridors in the Dublin region, making the overall bus system more convenient and useful for more



people. In addition, key elements of the Cycling Network Plan for the GDA will be delivered as part of these corridors.'

The revised GDA Cycle Network forms part of the Draft GDA Transport Strategy (refer to Section 2.3.4.5 below).

The Draft GDA Transport Strategy aims to:

- Increase cycle mode share to 12% by 2042;
- Provide 322km of Primary Cycle Network;
- Include 1,060km of Secondary Cycle Network; and
- Promote an additional 450,000 daily cycling trips.

The Draft GDA Transport Strategy sets out a range of measures and those of relevance to the Proposed Scheme are outlined in Table 2.10.

Table 2.10: Draft GDA Transport Strategy Measures

Measure Number	Measure	How the Proposed Scheme Meets the Measure
PLAN12 - Urban Design in Major Infrastructure Projects	'The NTA will incorporate a high standard of urban design and placemaking into the planning and design of all major public transport infrastructure schemes and will consider how greater biodiversity could be fostered.'	The overall landscape and urban realm design strategy for the Proposed Scheme aims to create attractive, consistent, functional and accessible places for people alongside the core bus and cycle facilities. In addition, opportunities have been sought to enhance the urban realm and landscape, where possible.
Measure PLAN13 – Urban Design in Walking and Cycling Projects	'In the design, planning and prioritisation of walking and cycling schemes, the NTA and the local authorities will ensure the incorporation of urban design and placemaking considerations.'	The overall landscape and urban realm design strategy for the Proposed Scheme aims to create attractive, consistent, functional and accessible places for people alongside the core bus and cycle facilities Along the route of the Proposed Scheme, improvements and enhancements will be made to footpaths, walkways, and pedestrian crossings. Additional landscaping and outdoor amenities will be provided, including junction reconfiguration, reinforcement of existing vegetation areas and the establishment of new urban realm and landscape opportunity
Measure PLAN14 – Reallocation of Road Space	'The NTA, in conjunction with the local authorities, will seek the reallocation of road space in Dublin City Centre, Metropolitan towns and villages, and towns and villages across the GDA to prioritise walking, cycling and public transport use and prioritise the placemaking functions of the urban street network.'	areas. The Proposed Scheme will support integrated sustainable transport usage through road space reallocation in support of infrastructure improvements for active travel (both walking and cycling), and the provision of enhanced bus priority measures for existing (both public and private) and all future services who will use the corridor.
MEASURE PLAN16 – The Road User Hierarchy	'The NTA, in the decision-making process around the design, planning and funding of transport schemes in the GDA, will be guided by the priority afforded to each mode in the Road User Hierarchy as set out in the Transport Strategy.'	The Proposed Scheme aligns with the measure as it will promote modal shift from private car to more sustainable forms of transport. It will enhance active travel networks and thus encourages the use of these modes reducing reliance on the private car.
Measure INT1 – Integration of all Modes in Transport Schemes	'It is the intention of the NTA, in the design and planning of transport schemes, to ensure that the needs of all transport modes are considered, as appropriate, based on the objectives of the scheme and on the road user hierarchy.'	The Proposed Scheme aligns with the measure as it will service the current and future transport needs of Dublin. It will enhance active travel networks and thus encourage the use of these modes reducing reliance on the private car.
Measure INT5 - Interchange	'It is the intention of the NTA, in conjunction with local authorities and transport operators, to ensure that passengers wishing to change between services on the transport network are provided with as safe, convenient and seamless interchange experience.'	The Proposed Scheme aligns with the measure as it will enhance the interchange between the various modes of public transport operating in the city and wider metropolitan area, both now and in the future. The design has been developed with this in mind and, in so far as possible, is seeking to provide for improved existing or new interchange opportunities with other transport services.
Measure INT14 – Walking and Cycling at Night	'The NTA and local authorities will ensure that personal security and safety for those travelling at night by walking and cycling are carefully considered in the design process for new	The Proposed Scheme has considered security and safety in its design, and it provides lighting as appropriate to the end use. The Proposed Scheme will include upgrades to existing public lighting.



Measure Number	·	
	schemes and in retrofitting existing schemes where such issues arise.'	
Measure INT15 – Accessible Infrastructure	'During the period of the Transport Strategy, the NTA will ensure that public transport infrastructure, and facilities in the GDA are made accessible for all users.'	The Proposed Scheme has been designed to include: More bus shelters, seating, accessible footways and bus infrastructure to make the bus transit experience more accessible for users of all abilities and ages; and Provision and enhancement of cycling facilities along the Proposed Scheme, creating routes that are safe, accessible and attractive for people of all abilities and ages.
Measure WALK3 – Improved Junctions	'The NTA, in conjunction with local authorities, will implement junction improvements across the GDA as follows: • To enhance safety at junctions, a programme of "narrowing" junctions by reducing kerb-line radii will be undertaken as a means of managing vehicular speeds; and • To enhance movement by pedestrians and cyclists, a programme of removal of slip lanes will be undertaken at appropriate locations, together with consideration of junction signalling changes to better balance the use of the junction between motorised and vulnerable modes.'	The Proposed Scheme will provide infrastructure that will support sustainable transport and will improve the safety of road users through junction improvement and the segregation of road vehicles and active travel modes. The design of each junction has given priority to pedestrian, cycle and bus movements. Junctions have been designed to ensure a high level of comfort and priority for sustainable modes of travel (e.g. walking, cycling and public transport) by prioritising the space and time allocated to these modes within the operation of a junction.
Measure WALK8 – Persons with Disabilities	'Local authorities in the GDA and the NTA will take full account of people with disabilities and pedestrians with mobility impairments when delivering transport schemes which affect the pedestrian environment; and will implement improvements to existing facilities where appropriate and encourage the enforcement of the Road Traffic Laws in this regard.'	An audit of the existing infrastructure provided for people with disabilities along the Proposed Scheme was carried out in 2020 to identify any existing issues for mobility-impaired persons. This audit has informed the design of the Proposed Scheme. The audit assessed footpaths, crossings / junctions, bus stops, parking and access for users with disabilities. Traffic signal layout design included accessibility considerations for the mobility impaired. Potential areas of conflict with other non-motorised users were considered to provide suitable separation where possible. The Proposed Scheme has been designed to include: • More bus shelters, seating, accessible footways and bus infrastructure to make the bus transit experience more accessible for users of all abilities and ages; and • Provision and enhancement of cycling facilities along the Proposed Scheme, creating routes that are safe, accessible and attractive for people of all abilities and ages.
Measure CYC1 – GDA Cycle Network	'It is the intention of the NTA and the local authorities to deliver a safe, comprehensive, attractive and legible cycle network in accordance with the updated Greater Dublin Area Cycle Network.'	The Proposed Scheme aligns with the measure as it will provide segregated cycling facilities along the route of the Proposed Scheme in both directions. The full route accords with Primary and Secondary routes identified in the updated GDA Cycle Network. These high-quality cycle tracks will generally be 2m in width offering a high level of service and will help to reduce dependency on private car use for short journeys
Measure PT2 – Climate Proofing New Public Transport Infrastructure	'The NTA will ensure that all new public transport infrastructure is proofed against the potential impacts arising from climate change.'	The Proposed Scheme aligns with the measure as it comprises transport infrastructure that supports the delivery of an efficient, low carbon and climate resilient public transport service.
Measure BUS1 – Core Bus Corridor Programme	'Subject to receipt of statutory consents, it is the intention of the NTA to implement the 12 Core Bus Corridors as set out in the BusConnects Dublin programme.'	The Proposed Scheme is part of the BusConnects Programme to enhance bus services and active travel options in the GDA.
Measure BUS10 – New Bus Stops and Shelters	'It is the intention of the NTA to continue to roll- out the program of bus stop and shelter provision, and to monitor potential for further expansion and upgrade during the lifetime of the strategy.'	The Proposed Scheme includes additional bus shelters, seating, accessible footways and bus infrastructure to make the bus transit experience more accessible for users.



Measure Number	Measure	How the Proposed Scheme Meets the Measure
Measure TM2 – Management of Urban Centres	'The NTA and relevant local authorities, in collaboration, will deliver the public transport, cycling and walking networks, and public realm that are required to serve local centres, and to facilitate a post-Covid recovery based on sustainable transport.'	The Proposed Scheme aligns with the measure as it will support sustainable transport modes through infrastructure improvements for active travel (both walking and cycling). The Proposed Scheme will bring greater accessibility to the City Centre and other strategic areas for people to avail of housing, jobs, amenities and services. It aims to mitigate any adverse effects that the proposals may have on the streets, spaces, local areas and landscape through the use of appropriate design responses. In addition, opportunities have been sought to enhance the urban realm and landscape design where possible.

The Draft GDA Transport Strategy is currently undergoing revisions arising out of the public consultation process. Nonetheless, the Draft GDA Transport Strategy puts the delivery of BusConnects Dublin, of which the Proposed Scheme is part, at the heart of its objectives. There is added emphasis on the delivery of public transport, active travel and enhanced accessibility to sustainable modes of transport, all of which the Proposed Scheme will help to deliver.

2.3.4.4 Regional Spatial Economic Strategy for the Eastern and Midland Region 2019 - 2031

The principal purpose of the Eastern and Midland Regional Assembly (EMRA) Regional Spatial Economic Strategy 2019 – 2031 (hereafter referred to as RSES) (EMRA 2019a) is to support the implementation of Project Ireland 2040 by providing a long-term strategic planning and economic framework for the development of the Region. A SEA and AA were produced as part of the RSES.

The RSES represents the Regional tier for planning policy and provides a vision; a spatial plan and investment framework to shape future development of the Eastern and Midland Region to the year 2031. There are also Sub-Regional planning functions; Strategic Planning Areas. The RSES was formally adopted in June 2019 by EMRA and replaces the previous Regional Planning Guidelines for the Greater Dublin Area 2010 – 2022 (Regional Planning Guidelines Office 2010).

The RSES provides key environmental, economic, and social principles for the region. These principles are:

- Healthy Placemaking to create healthy and attractive places to live, work and study;
- Climate Action to enhance climate resilience and accelerate a transition to a low carbon economy;
 and
- Economic Opportunity to create the right conditions and opportunities for the region to realise sustained economic growth and employment that ensures good living standards for all.

The RSES develops Regional Strategic Outcomes (RSOs) that are aligned to the principles above. These are aligned to the UN's SDGs (UN 2015), EU thematic objectives and the NPF (Government of Ireland 2018a).

The RSOs relevant to the Proposed Scheme and the principles to which each is aligned, are:

- Number 2 Compact Growth and Urban Regeneration 'Healthy Placemaking';
- Number 4 Healthy Communities 'Healthy Placemaking';
- Number 6 Integrated Transport and Land Use 'Climate Change';
- Number 9 Support the Transition to Low Carbon and Clean Energy 'Climate Change';
- Number 14 Global City Region 'Economic Opportunity'; and
- Number 15 Enhanced Strategic Connectivity 'Economic Opportunity'.

In the RSES, the policy responses are known as Regional Policy Objectives (RPOs). Those RPOs that relate to the Proposed Scheme are as follows:

'RPO3.5: Identification of suitable employment and residential lands and suitable sites for infrastructure should be supported by a quality site selection process that addresses environmental concerns such as landscape, cultural heritage, ensuring the protection of water quality, flood risks and biodiversity as a minimum'.



'RPO4.2: Infrastructure investment and priorities shall be aligned with the spatial planning strategy of the RSES. All residential and employment developments should be planned on a phased basis in collaboration with infrastructure providers so as to ensure adequate capacity for services (e.g. water supply, wastewater, transport, broadband) is available to match projected demand for services and that the assimilative capacity of the receiving environment is not exceeded'

The Dublin Metropolitan Area Strategic Plan (hereafter referred to as the Dublin MASP) (EMRA 2019b) is contained within the RSES and identifies the strategic planning and investment framework to enable growth. The Dublin MASP is aligned with the RSOs in the RSES to support integrated transport and land use. The vision for the Dublin MASP is as follows:

'Over the years to 2031 and with a 2040 horizon, the Dublin metropolitan area will build on our strengths to become a smart, climate resilient and global city region, expanding access to social and economic opportunities and improved housing choice, travel options and quality of life for people who live, work, study in or visit the metropolitan area'.

To achieve the vision, the Dublin MASP sets 'Guiding Principles'. Those most relevant to the Proposed Scheme are set out below.

'Compact sustainable growth and accelerated housing delivery – To promote sustainable consolidated growth of the Metropolitan Area, including brownfield and infill development, to achieve a target to 50% of all new homes within or contiguous to the built-up area of Dublin City and suburbs, and at least 30% in other settlements. To support a steady supply of sites and to accelerate housing supply, in order to achieve higher densities in urban built up areas, supported by improved services and public transport.

Integrated Transport and Land use – To focus growth along existing and proposed high quality public transport corridors and nodes on the expanding public transport network and to support the delivery and integration of 'BusConnects', DART expansion and LUAS extension programmes, and Metro Link, while maintaining the capacity and safety of strategic transport networks (emphasis added).

Increased employment density in the right places – To plan for increased employment densities within Dublin City and suburbs and at other sustainable locations near high quality public transport nodes, near third level institutes and existing employment hubs, and to relocate less intensive employment uses outside the M50 ring and existing built-up areas.

Alignment of growth with enabling infrastructure – To promote quality infrastructure provision and capacity improvement, in tandem with new development and aligned with national projects and improvements in water and wastewater, sustainable energy, waste management and resource efficiency.

Metropolitan Scale Amenities – To enhance provision of regional parks and strategic Green Infrastructure, to develop an integrated network of metropolitan scale amenities, and to develop greenways/blueways along the canals, rivers and coast, as part of the implementation of the National Transport Authority's Cycle Network Plan for the Greater Dublin Area.'

A number of RPOs are relevant to the Proposed Scheme:

'RPO 5.2: Support the delivery of key sustainable transport projects including Metrolink, DART and LUAS expansion programmes, BusConnects and the Greater Dublin Metropolitan Cycle Network and ensure that future development maximises the efficiency and protects the strategic capacity of the metropolitan area transport network, existing and planned'.

'RPO 5.3: Future development in the Dublin Metropolitan Area shall be planned and designed in a manner that facilitates sustainable travel patterns, with a particular focus on increasing the share of active modes (walking and cycling) and public transport use and creating a safe attractive street environment for pedestrians and cyclists.'



'RPO 5.6: The development of future employment lands in the Dublin Metropolitan Area shall follow a sequential approach, with a focus on the re-intensification of employment lands within the M50 and at selected strategic development areas and provision of appropriate employment densities in tandem with the provision of high-quality public transport corridors.'

'RPO 5.8: Support the promotion and development of greenway infrastructure and facilities in the Dublin metropolitan area and to support the expansion and connections between key strategic cycle routes and greenways as set out in the NTA Greater Dublin Area Cycle Network Plan.

The Dublin MASP sets out a list of key transport infrastructure investments in the metropolitan area as supported by National policy.

'RPO 8.7: To promote the use of mobility management and travel plans to bring about behaviour change and more sustainable transport use'.

'RPO 8.9: The RSES supports delivery of the bus projects set out in Table 8.3 subject to the outcome of appropriate environmental assessment and the planning process'.

The bus projects include:

- 'Core Bus Corridors comprising 16 radial routes and 3 orbital routes in Dublin';
- 'Regional Bus Corridors connecting the major regional settlements to Dublin'; and
- 'Improvements to bus waiting facilities.'

The cycling objectives include:

- 'Delivery of the cycle network set out in the NTA Greater Dublin Area Cycle Network Plan inclusive of key commuter routes and urban greenways on the canal, river and coastal corridors';
- 'Investment priorities for cycleways feasibility and route selection studies for cycleways shall identify and subsequently avoid high sensitivity feeding or nesting points for birds and other sensitive fauna'; and
- 'Delivery of the National Cycle Plan within the Region inclusive of the Greenway and Blueway projects.'

The need for the Proposed Scheme is supported by the RSES. BusConnects (of which the Proposed Scheme is part of) is identified as a key infrastructure project to deliver on the principles of Healthy Placemaking, Climate Action and Economic Opportunity, which will support the regional growth strategy for the Eastern and Midland Region including the Dublin MASP area. The Proposed Scheme will support continued improved integration of transport with land use planning. The delivery of improved high-capacity CBCs will enable and support the delivery of both residential and economic development opportunities, facilitating the sustainable growth of Dublin City and its metropolitan area. The dedicated bus lanes proposed will significantly increase bus travel speeds and reliability, while the cycle track infrastructure will promote modal shift from private car to more sustainable forms of transport. The RSES not only seeks an improved and enhanced bus network but also places cycling at the core of its transport objectives.

2.3.4.5 Greater Dublin Area Cycle Network Plan 2013

The GDACNP (NTA 2013) is a Regional level plan for an integrated cycle network across the seven local authorities comprising the GDA. It includes an Urban Network, Inter-Urban Network, and a Green Route Network for the GDA. A SEA and AA were produced as part of the GDACNP. The context for the GDACNP is given as:

'The Irish Government, the NTA and various State Agencies are committed to ensuring that cycling as a transport mode is supported, enhanced and exploited, in order to achieve strategic objectives and reach national goals.'

The following are the networks identified in the GDACNP:

• 'The Urban Cycle Network at the Primary, Secondary and Feeder Level':



- 'Primary corridors are the main cycle arteries that cross urban area and carry most of the traffic;
- o Secondary corridors links between the principal cycle routes and local zones; and
- Feeder corridors are connections from zones to the network levels above and / or cycle routes within local zones.'
- 'The Inter-Urban Cycle Network linking the relevant sections of the Urban Network and including the elements of the National Cycle Network within the GDA. It shall also include linkages to key transport locations outside of urban areas such as airports and port'; and
- 'The Green Route Network being cycle routes developed predominately for tourist, recreational and leisure purposes.'

As discussed in Section 2.2.1.3, there are a number of primary and orbital cycle routes identified running along the majority of the Proposed Scheme (Radial Cycle Route 3, 4, 5 and Orbital Cycle Route N04), while there are a number of secondary cycle routes (including N01, N03 and N04) and greenways (Royal Canal and River Tolka Greenway) along or parallel to the Proposed Scheme. Image 2.1 highlights the Proposed Scheme in the context of the planned cycle network.

The need for the Proposed Scheme is supported by the GDACNP as it will provide infrastructure that will support and enhance cycling as a transport mode, including the delivery of infrastructure for specific routes identified as part of the GDACNP.

2.3.4.6 Draft Greater Dublin Area Cycle Network Plan 2021

The Draft Greater Dublin Area Cycle Network Plan (hereafter referred to as the Draft GDACNP) (NTA 2021b) is a Regional level plan for an integrated cycle network across the GDA. The original GDACNP (NTA 2013) sought to identify the links needed to provide for an adequate cycling network. The Draft GDACNP aims to strengthen access and local permeability and offer greater cycling connectivity between Dublin and GDA Towns.

The vision of the Draft GDACNP is set out, as follows:

'The Greater Dublin Area Cycle Network seeks to be an inclusive cycling environment that is safe for all cycling abilities and ages with strong functional and recreational connectivity between homes and key destinations'.

The main goals of the Draft GDACNP are to:

- 'Increase participation';
- 'Improve safety and accessibility';
- 'Improve connectivity'; and
- 'Create a navigable and coherent network.'

The following are the networks identified and classified in the Draft GDACNP:

- 'Primary Arterial Main cycling arterials enabling high levels of utility movements among town centres and Dublin City in a radial manner';
- 'Primary Orbital Main cycling arterials enabling high levels of utility movements orbitally among Dublin's suburban town centres':
- 'Secondary Moderately trafficked cycling connections between local zones and other network classifications, and provides resilience to the Primary Networks';
- 'Greenway Utility Parkland, coastal or waterway links providing utility functions for commuting, education, community service access and onward transport connections';
- 'Greenway Leisure Parkland, coastal or waterway links providing recreational and leisure functions';
- 'Inter Urban Routes which connect towns and urban centres over longer distances throughout the GDA'; and



• 'Feeder - Localised cycling connections providing access among residential areas and local zones as well as providing access onto other classifications.'

It outlines that projects that may interact / impact with the Draft GDACNP include BusConnects and comments, as follows:

'BusConnects Dublin is a 10-year programme to improve the quality, speed and reliability of bus service in the Dublin area. As part of its delivery 16 Core Bus Corridors (CBCs) are proposed, each with segregated cycle lanes and/or tracks. A limited number of quiet routes for cycling are proposed in parallel to some sections of the CBCs'.

The Draft GDACNP is subject to change, however, it demonstrates a further commitment by the NTA to provide an enhanced cycle network within the GDA. BusConnects Dublin, of which the Proposed Scheme forms part, will deliver the infrastructure necessary to expand and enhance the cycle network in line with the objectives of the Draft GDACNP. This supports the need for the Proposed Scheme.

2.3.5 Local Policy Context

The Proposed Scheme is located within two local authority functional areas; Fingal County Council (FCC) and Dublin City Council (DCC). The Proposed Scheme will be within FCC from where it will commence at the R108 Ballymun Road / St. Margaret's Road Junction, approximately to the R108 Ballymun Road / R104 Santry Avenue Junction. The remainder of the Proposed Scheme will be within DCC.

2.3.5.1 Fingal Development Plan 2017 - 2023

The aim of the Fingal Development Plan 2017 - 2023 (hereafter referred to as the FDP) (FCC 2017) is to build on the county council's previous successes and ensure that the strengths of the residents, communities, built and natural heritage, infrastructure and tourism are used to their full potential. A SEA, AA, Flood Risk Assessment (FRA) and Natura Impact Statement (NIS) were produced as part of the FDP.

Strategic Policy 15 of the FDP sets out the following:

'Seek the development of a high quality public transport system throughout the County and linking to adjoining counties, including the development of the indicative route for New Metro North and Light Rail Corridor, improvements to railway infrastructure including the DART Expansion Programme, Quality Bus Corridors (QBCs) and Bus Rapid Transit (BRT) systems, together with enhanced facilities for walking and cycling.'

Under the 'Bus, Quality Bus Corridor (QBC) and Bus Rapid Transit (BRT)' section of the FDP, it states that 'the bus is the most flexible form of public transport and currently has the highest modal share.'

The FDP transport statement of policy aims to promote movement from both within, to and from Fingal, through an integration of land use planning with sustainable transport by prioritising walking, cycling and public transport. Transport policies of particular relevance are set out in Table 2.11.



Table 2.11: FDP Key Transport Policies

Objective	Transport Policies (Relevant to the Proposed Scheme)	How the Proposed Scheme Meets the Policy
MT01	'Support National and Regional transport policies as they apply to Fingal. In particular, the Council supports the Government's commitment to the proposed new Metro North and DART expansion included in Building on Recovery: Infrastructure and Capital Investment 2016-2021. The Council also supports the implementation of sustainable transport solutions.'	The Proposed Scheme aligns with the objective as it is a 'sustainable transport solution'. In addition, the traffic and transport assessment has considered the National and Regional Transport Policies as they apply to Fingal. The Proposed Scheme will enhance the interchange between the various modes of public transport operating within Fingal. The Proposed Scheme will provide the infrastructure to deliver a modal shift from private car usage to sustainable transport.
МТ02	'Support the recommendations of the National Transport Authority's Transport Strategy for the Greater Dublin Area 2016- 2035 to facilitate the future sustainable growth of Fingal'	The Proposed Scheme aligns with the objective as the BusConnects Dublin Programme is the NTA's programme to greatly improve bus services in the GDA of which the Proposed Scheme is part. The Proposed Scheme delivers the implementation of major public transport projects identified within the GDA Transport Strategy (NTA 2016a) as part of the BusConnects Core Bus Network.
MT13	'Promote walking and cycling as efficient, healthy, and environmentally-friendly modes of transport by securing the development of a network of direct, comfortable, convenient and safe cycle routes and footpaths, particularly in urban areas.'	The Proposed Scheme aligns with the policy objective as it will provide segregated cycling facilities along the Proposed Scheme in both directions. These high-quality cycle lanes will be 2m in width, where feasible, offering a high level of service and will help to reduce dependency on private car use for short journeys. Along the route, improvements and enhancements will be made to footpaths, walkways and pedestrian crossings, generally enhancing permeability and facilitating active travel options.
MT19	'Design roads and promote the design of roads, including cycle infrastructure, in line with the Principles of Sustainable Safety in a manner consistent with the National Cycle Manual and the Design Manual for Urban Roads and Streets.'	The Proposed Scheme aligns with the objective as it has considered the Design Manual for Urban Roads and Streets and the National Cycle Manual (NTA 2011).
MT33	'Facilitate and promote the enhancement of bus services through bus priority measures including bus lanes and bus gates. Support the NTA in the implementation of Bus Rapid Transit from Blanchardstown to Belfield and from Swords to Merrion Square, subject to detailed design.'	The Proposed Scheme aligns with the objective as it will provide the infrastructure necessary for a CBC (supporting a bus based solution) from the northern suburbs of Dublin into the City Centre. It will enhance the capacity and potential of the public transport system by improving bus speeds, reliability, and punctuality through the provision of bus lanes and other measures to provide priority to bus movement over general traffic movements.

2.3.5.2 Local Area Plans and Masterplans within the FDP Area Relevant to the Proposed Scheme

There are no relevant Local Area Plans (LAPs) along the Proposed Scheme corridor within the FDP (FCC 2017) area. However, there is the 'aspirational' Northwood Masterplan which is located at the junction of St. Margaret's Road and R108 Ballymun Road and only adjoins the Proposed Scheme for a very short section of approximately 70m.

Table 2.12: FCC Aspirational Masterplan

Development Strategy / Masterplans	Reference / Section	Objective	Proposed Scheme Response
Northwood Masterplan	Aspiration	Objectives relevant to the Proposed Scheme include: • Facilitate provision of an underpass to include provision for a car, bus, cycle, and pedestrian link to link lands east and west of the R108 to enhance connectivity.	The Proposed Scheme is located south of the proposed underpass location outlined in the Northwood Masterplan, and it will not impact the future delivery of the objective.



2.3.5.3 Draft Fingal Development Plan 2023 – 2029

The published Draft Fingal Development Plan 2023 – 2029 (hereafter referred to as the Draft FDP) (FCC 2021) sets out in Chapter 6 (Connectivity and Movement) under the heading of 'Public Transport' that it recognises the role of transportation policy in addressing climate change. The Draft FDP highlights the need to shift towards sustainable transport modes. It aims to facilitate this through designing the county's built environment to prioritise more sustainable travel options and promote the most carbon efficient modes. Policy CMP1 states to:

'Support the decarbonisation of motorised transport and facilitate modal shift to walking, cycling and public transport and taking account of National and Regional policy and guidance, while supporting an efficient and effective transport system.'

BusConnects is noted as benefiting Santry (including Ballymun) in ongoing residential and commercial expansion in the area.

Objective CMO2 supports the commitment to modal shift and states that FCC will:

'Work with the NTA to develop mode share targets for the County to achieve and monitor a transition to more sustainable modes including walking, cycling and public transport, during the lifetime of this Plan. This includes providing targeted infrastructure in the most appropriate locations and prioritising development at the most accessible locations in order to achieve the appropriate levels of integration and sustainable transport provision.'

Major projects identified as key growth enablers such as BusConnects will facilitate Fingal's vision for sustainable mobility and the transformative potential on travel from the dominance of the car to public transport. Policy CMP18 states:

'Support the provision of a high-quality public transportation system that is accessible to all to serve the needs of the County and to enable a significant shift from car-based travel to public transport.'

Objective CMO22 sets out the enabling of infrastructure projects and outlines that FCC will:

'Support the delivery of key sustainable transport projects including MetroLink, BusConnects, DART+ and LUAS expansion programme so as to provide an integrated public transport network with efficient interchange between transport modes to serve needs of the County and the mid-east region in collaboration with the NTA, TII and Irish Rail and other relevant stakeholders.'

Objective CMO23 further sets out support for the Proposed Scheme and states that FCC will:

'Support NTA and other stakeholders in implementing the NTA Strategy including MetroLink, BusConnects, DART+, LUAS and the GDA Cycle Network.'

Policy CMP26 understands the importance of strategic connections for Fingal as set out in National and Regional policy objectives and states that FCC will:

'Support the economic competitiveness of the County through the protection and enhancement of international and regional accessibility and inter–urban connectivity in accordance with policy objectives of the NPF and RSES for the region.'

2.3.5.4 Fingal County Council Climate Change Action Plan 2019 - 2024

The Fingal County Council Climate Change Action Plan 2019 - 2024 (hereafter referred to as the FCC Climate Action Plan) (FCC 2019) is part of Dublin's four local authorities who have joined together to develop Climate Change Action Plans. It is a collaborative response to the impact that climate change is having on the Dublin Region, and their commitment to lead by example in tackling this global issue. The FCC Climate Action Plan is unique to its functional area and contains 133 actions that are ongoing or planned within FCC, covering five key action areas; Energy and Buildings, Transport, Flood Resilience, Nature-Based Solutions and Resource Management (waste and water). There are four key targets:



- 1. 33% better energy use by the Council by 2020;
- 2. 40% reduction in the Council's greenhouse gas emissions by 2030;
- 3. To make Dublin a climate resilient region, by reducing the impacts of future (and current) climate change-related events; and
- 4. To actively engage and inform citizens on climate change.

The FCC Climate Action Plan focuses on the promotion of active travel and to encourage the uptake of cycling and walking via improving pedestrian and cycling infrastructure. One of the Public Transport actions number T24 is specifically related to the Proposed Scheme:

'Support the development and expansion of existing public transport services including MetroLink, BusConnects and DART expansion to Balbriggan'.

2.3.5.5 Dublin City Development Plan 2016 - 2022

The Dublin City Development Plan 2016 - 2022 (hereafter referred to as the DCDP) (DCC 2016a) guides the future growth and development of the jurisdiction of DCC. A SEA, AA and Strategic Flood Risk Assessment (SFRA) were produced as part of the DCDP.

The vision of the DCDP is to champion compact city living, distinct character, a vibrant culture, and a diverse, smart, green, innovation-based economy. In the longer term (25 to 30 years), DCC aims to establish the city as one of Europe's most sustainable, dynamic, and resourceful city regions. The DCDP places sustainable transport as a core principle in the future development of the city:

Within the next 25 to 30 years, Dublin will have an established international reputation as one of Europe's most sustainable, dynamic and resourceful city regions. Dublin, through the shared vision of its citizens and civic leaders, will be a beautiful, compact city, with a distinct character, a vibrant culture, and a diverse, smart, green, innovation-based economy. It will be a socially inclusive city of urban neighbourhoods, all connected by an <u>exemplary public transport, cycling and walking system</u> and interwoven with a quality bio-diverse green space network. In short, the vision is for a capital city where people will seek to live, work, experience, invest and socialise, as a matter of choice.'

In 'Translating the Core Strategy into Development Plan Policies and Objectives', the core strategy has the following supports:

'Dublin City Council will work with the emerging strategy of the National Transport Authority and supplement it with supporting local improvements, particularly to the city centre environment through the implementation of the public realm strategy and locally focused objectives.'

The DCDP recognises that increasing capacity on public transport including bus corridors is a means to promoting modal change and active travel.

Within the transport objectives of the DCDP, bus improvements are identified as projects to be supported. The key policies are set out in Table 2.13.



Table 2.13: DCDP Transport Policies (Relevant to Bus Improvements)

Transport Policies	How the Proposed Scheme meets the Policy
'MT3: To support and facilitate the development of an integrated public transport network with efficient interchange between transport mode, serving the existing and future needs of the city in association with relevant transport providers, agencies and stakeholders.'	The Proposed Scheme aligns with the policy as it will enhance the interchange between the various modes of public transport operating in the city and wider metropolitan area, both now and in the future. The design has been developed with this in mind and, in so far as possible, is seeking to provide for improved existing or new interchange opportunities with other transport services. The BusConnects Dublin Programme is the NTA's programme to greatly improve bus services in the GDA, of which the Proposed Scheme is part.
MT4: To promote and facilitate the provision of Metro, all heavy elements of the DART Expansion Programme including DART Underground (rail interconnector), the electrification of existing lines, the expansion of Luas, and improvements to the bus network in order to achieve strategic transport objectives.'	The Proposed Scheme aligns with the policy as it will improve the bus network along the scheme corridor.
'MT04: To support improvements to the city's bus network and related services to encourage greater usage of public transport in accordance with the objectives of the NTA's strategy and the governments 'Smarter Travel' document.'	The Proposed Scheme aligns with the policy as the BusConnects Dublin Programme is the NTA's programme to greatly improve bus services in the GDA, of which the Proposed Scheme is part of. It will support the objectives in the Smarter Travel (DTTAS 2009a) document by providing improvements to pedestrian and cycle amenities along the proposed route.
'MT05 (i): 'To facilitate and support measures proposed by transport agencies to enhance capacity on existing public transport lines and services, to provide/improve interchange facilities and provide new infrastructure.'	The Proposed Scheme aligns with the policy as the BusConnects Dublin Programme is the NTA's programme to greatly improve bus services in the GDA, of which the Proposed Scheme is part.
'MT11: To continue to promote improved permeability for both cyclists and pedestrians in existing urban areas in line with the National Transport Authority's document 'Permeability – a best practice guide.'	The Proposed Scheme aligns with the policy as Chapter 6 (Traffic & Transport) of the EIAR has considered permeability as part of the design process. A prime example of this is the new pedestrian and cyclist underpass at R101 North Circular Road in Phibsborough.
MT20: To increase capacity of public transport, cycling and walking, where required, in order to achieve sustainable transportation policy objectives. Any works undertaken will include as an objective, enhanced provision for safety, public transportation, cyclists and pedestrians, and will be subject to environmental and conservation considerations.	The Proposed Scheme aligns with the policy as it will provide the infrastructure required to increase the capacity of bus, cycle and pedestrian networks along the Proposed Scheme corridor. Furthermore, the Proposed Scheme will provide enhanced safety through the provision of segregated cycling facilities.

2.3.5.6 Local Area Plans within the DCC Area Relevant to the Proposed Scheme

The Proposed Scheme is within the Ballymun Local Area Plan (hereafter referred to as the Ballymun LAP) (DCC 2017a) from the R104 Ballymun Lane / R108 Ballymun Road Junction, along R108 Ballymun Road as far as Ballymun Library. The Ballymun LAP sets out a range of objectives, and those considered most relevant to the Proposed Scheme are set out in Table 2.14.



Table 2.14: Ballymun LAP

LAP	Reference / Section	Objective	Scheme Response
Ballymun LAP	4.1 Vision	KP4: To create distinctive urban places through the use of intelligent urban design and good quality materials having regard to the existing palette of materials and finishes in the area.	Through the process of developing the Proposed Scheme, a typology and palette of proposed materials was developed to create a consistent design response for various sections of the route. The proposed materials were based on the existing landscape character, existing materials and historical materials, while also identifying areas for betterment through the use of higher quality surface materials. This approach to generally enhancing urban design and quality of materials used is in line with Objective KP4.
	4.1 Vision	KP5: To complete outstanding infrastructure to enhance connectivity both within Ballymun and to the surrounding area, and to service the remaining development sites.	The Proposed Scheme will facilitate this objective as it will create attractive, consistent, functional and accessible places for people alongside the core bus and cycle facilities.
	5.4 Movement	MO3: Facilitate the delivery of a core bus corridor through Ballymun as proposed in the NTA Transport Strategy.	The Proposed Scheme has been designed to ensure a high level of comfort and priority for sustainable modes of transport such as walking and cycling by prioritising the space and time each user group is allocated and ensure priority is given to these modes of transport.
	5.4 Movement	MO4: Work with the NTA to ensure that the recommendations of the bus network review are implemented in Ballymun, in particular seeking a new connection between Ballymun and Dublin Airport.	Whilst the Proposed Scheme does not extend directly as far as Dublin Airport to the north, it does provide the infrastructure required to facilitate enhanced sustainable transport and enable services to and from Dublin Airport and the city centre that operate along this corridor now and into the future in an efficient and effective manner.
	5.5 Urban Form & Design	UD1: Create high quality urban spaces through the use of quality urban design.	The Proposed Scheme will provide an upgraded pedestrian network, road crossings and junctions. In addition, urban realm works will be undertaken at key locations with higher quality materials and planting to enhance the pedestrian experience.

Figure 2 in the Ballymun LAP 'Dublin City Development Plan 2016 – 2022 (section 15.1.1.2)', includes 'Enhanced Connectivity' across the R108 Ballymun Road, north of Coultry Gardens as a 'Key Development Principle'.

2.3.5.7 Phibsborough Local Environmental Improvements Plan 2017 - 2022

A portion of the Proposed Scheme lies within the Phibsborough Local Environmental Improvements Plan (hereafter referred to as the Phibsborough LEIP) (DCC 2017b) area, from where Glasnevin Cemetery interacts with R135 Finglas Road (on the Finglas Section) and where R108 Botanic Road interacts with Marguerite Road at Hart's Corner (on the Ballymun Section). Both sections will meet at R108 Phibsborough Road and will continue south to R135 Western Way and R108 Constitution Hill.

The primary focus of the Phibsborough LEIP is the improvement of the urban realm and those parts of the urban neighbourhood which are for use by everyone, and includes streets, squares, parks, public buildings and accessible ground floor uses.

The Phibsborough LEIP sets out a range of objectives, and those considered most relevant to the Proposed Scheme are set out in Table 2.15.



Table 2.15: Phibsborough LEIP

LAP	Reference / Section	Objective	Scheme Response
Phibsborough LEIP	4.2 Open Space and Green Infrastructure	Broadstone Park / Blessington Street Park Proposed improvements: To the north of the park the ground levels rise sharply to the North Circular Road where The Soldier statue provides a focal point. Proposals by the National Transport Authority to provide a cycle way along this route will likely require alterations to this end of the park. As part of any such work it is an objective to enhance the setting of the park as a passive civic space, with connections across the North Circular Road to the library.	The Proposed Scheme will facilitate this objective as it will provide an underpass under the R101 North Circular Road at Phibsboro Library. Once installed, the area will be relandscaped to a high quality. Proposals include the use of stone cobble setts for mixed use areas, the reinstatement of the War of Independence Irish Volunteers Memorial Statue and the existing community garden in front of Phibsboro Library within the extended park in the location of the proposed North Circular Road Underpass.
	8.1 Public Realm & Open Space	2: Create a new civic space linking the Library to 'the Soldier' denoting an entrance to the Village and an enhanced access and connection to Broadstone Park. As part of this explore options for screening the gable of the old cinema (Des Kelly's).	The overall landscape and urban realm design strategy for the Proposed Scheme aims to create attractive, consistent, functional and accessible places for people alongside the core bus and cycle facilities. It aims to mitigate any adverse effects that the proposals may have on the streets, spaces, local areas and landscape through the use of appropriate design responses. In addition, opportunities have been sought to enhance the urban realm and landscape design, especially the proposed North Circular Road Underpass which will enable a new shared pedestrian and cycle route enhancing access.
	8.1 Public Realm & Open Space	8. Implement the objectives of the Dublin City Canals Report and this Plan, in association with Waterways Ireland and the National Transport Authority, namely:- b) New bridges over the canal, at Mountjoy Prison, Cross Guns Bridge and Mount Bernard Park.	The Proposed Scheme will facilitate this objective as it will provide a new pedestrian and cycle bridge adjacent to Cross Guns Bridge over the Royal Canal.
	8.1 Public Realm & Open Space	9: Continue to develop Blessington Street Park and Basin: including d) Upgrade the entrance to the Park from the North Circular Road, and the setting of the 'Soldier', to include new access gates, pedestrian and cycle access and landscaping.	The Proposed Scheme will facilitate this objective as it will create attractive, consistent, functional and accessible places for people alongside the core bus and cycle facilities.

2.3.5.8 Draft Dublin City Development Plan 2022 - 2028

Stage 1 (Pre-Draft Stage) has been completed by DCC and they have now commenced Stage 2. On 25 November 2021, DCC published the Draft Dublin City Development Plan 2022 – 2028 (hereafter referred to as the Draft DCDP) (DCC 2021a). Public consultation on the Draft DCDP concluded in February 2022. Whilst An Bord Pleanála is required to have regard to the development plan in force at the date upon which it makes its decision on the application for approval, as opposed to any draft Development Plan, there are a number of aspects of the current Draft DCDP which are of note.

The Draft DCDP sets out in Chapter 8 (Sustainable Movement and Transport) under the heading 'Introduction' that, 'Sustainable and efficient movement of people and goods is crucial for the success and vitality of the city.' It continues:

'The policy approach promotes the integration of land use and transportation, improved public transport and active travel infrastructure, an increased shift towards sustainable modes of travel and an increased focus on public realm and healthy placemaking, while tackling congestion and reducing transport related CO₂ emissions.'

Chapter 8 of the Draft DCDP further states under the heading 'Sustainable Modes' that:



'Key strategic transport projects such as the proposed Metrolink, DART+, BusConnects programme and further LUAS Line and rail construction and extension will continue the expansion of an integrated public transport system for the Dublin region and have the potential for a transformative impact on travel modes over the coming years. Dublin City Council actively supports all measures being implemented or proposed by other transport agencies to enhance capacity on existing lines/services and provide new infrastructure.'

Chapter 8 of the Draft DCDP also recognises under the heading 'Challenges' that:

'Ireland is committed to cutting it greenhouse gas emissions by at least 51% by 2030 and to achieve this, a significant mode shift to active travel and public transport as well as decarbonised/low carbon mobility is required. Despite a positive shift in the travel behaviours of commuters, congestion and transport related CO₂ emissions have continues to rise. One of the significant challenges is the need to enable and foster behavioural change to support continued mode shift to more sustainable options.'

The Draft DCDP is set to be adopted in 2022. Although the Draft DCDP is subject to change, it is clear that BusConnects is an important consideration, and its development is to be considered as part of the shaping of emerging policy for the city.

2.3.5.9 Dublin City Council Climate Action Plan 2019 - 2024

DCC's Climate Change Action Plan 2019 – 2024 (hereafter referred to as the DCC Climate Change Action Plan) (DCC 2019) was adopted in May 2020. A SEA and AA were produced as part of the DCC Climate Change Action Plan .

The DCC Climate Change Action Plan is a collaborative response to the impact that climate change is having on the Dublin Region, and DCC's commitment to lead by example in tackling this global issue. The DCC Climate Change Action Plan contains 219 actions that cover five key areas; Energy and Buildings, Transport, Flood Resilience, Nature-Based Solutions and Resource Management (waste and water). There are four key targets:

- 1. '33% better energy use by the Council by 2020';
- 2. '40% reduction in the Council's greenhouse gas emissions by 2030';
- 3. 'To make Dublin a climate resilient region, by reducing the impacts of future (and current) climate change-related events'; and
- 4. 'To actively engage and inform citizens on climate change'.

The DCC Climate Change Action Plan focuses on the sustainable transport measures to reduce pollutants and to achieve modal shift from private car to public transport. One of the Public Transport actions, number T22, is specifically related to the Proposed Scheme in terms of DCC liaising with the NTA on the BusConnects Programme.

The Proposed Scheme, through the provision of enhanced public transport infrastructure, will help to achieve DCC's targets as set out in the DCC Climate Change Action Plan.

2.3.5.10 The Heart of Dublin - City Centre Public Realm Masterplan 2016

The Heart of Dublin – City Centre Public Realm Masterplan (DCC 2016b) for Dublin City Centre was published by DCC in 2016. The overall vision is one of a pedestrian friendly core within the City Centre, so that the city can be easy, comfortable, and enjoyable to move within. The Heart of Dublin – City Centre Public Realm Masterplan will require the full completion of the planned public transport network. The Heart of Dublin – City Centre Public Realm Masterplan includes the part of the Proposed Scheme at R148 Arran Quay / R148 Ormond Quay.

The landscape and urban realm proposals for the Proposed Scheme are based on an urban context and landscape character analysis of the route. The proposals have been informed through discussions with the NTA, local authorities and stakeholders. The overall landscape and urban realm design strategy for the route aims to create attractive, consistent, functional and accessible places for people alongside the bus and cycle facilities. It aims to mitigate any adverse effects that the proposals may have on the streets, spaces, local areas and



landscape through the use of appropriate design responses. In addition, opportunities have been sought to enhance the urban realm and landscape design, where possible. In the context of the above, the Proposed Scheme is therefore compliant with the Heart of Dublin – City Centre Public Realm Masterplan.

A comprehensive tree survey was conducted which analysed the quality and character of the existing trees along the Proposed Scheme. The information from the survey has been used to inform the design proposals by seeking to avoid the higher quality trees and identifying measures which will be put in place during detailed design and construction to mitigate potential effects on the trees.

2.3.5.11 Your City Your Space - Dublin City Public Realm Strategy

The Your City Your Space – Dublin City Public Realm Strategy (DCC 2012) was published in 2012. It seeks to co-ordinate the approach to the public realm and to address its many existing challenges through a series of actions. The Your City Your Space – Dublin City Public Realm Strategy includes part of the Proposed Scheme from the junction where Whitworth Road and R108 Phibsborough Road meets, down R108 Phibsborough Road to R135 Western Way, R108 Constitution Hill and R132 Church Street to R148 Arran Quay. The design principles for these areas are set out in Table 2.16.

Table 2.16: Dublin City Public Realm Strategy Design Policies

Public Spaces	Desired Character and Experience	Design Policies
Historic Approach Routes	These major routes are high quality routes for moving around and navigating the inner suburbs.	Building proposals to enclosures must protect historic character and achieve high quality, emphasising the importance of these streets in the neighbourhoods they pass through.
Link Routes	These streets are important linking routes in the city and often contain commercial and cultural attractions, as such there is a high quality public realm that is coherent and consistent in design and constructed using high quality materials leading to a pleasant environment, which it is easy to move around in with a mix of activities which make these streets important and interesting linking routes.	Improve the quality of experience by rebalancing pedestrian, cycle and vehicular movement and improve the environment through greening and de-cluttering.
Future / Enhanced Connections	These are proposed improvements to street connections within districts and to destinations.	Where connections exist already, the pedestrian environment will be brought up to the standard of other Linking Routes. For future routes Dublin City Council will work with stakeholders to form good quality street connections.

The landscape and urban realm proposals for the Proposed Scheme are based on an urban context and landscape character analysis of the route. The proposals have been informed through discussions with the NTA, local authorities and stakeholders. The overall landscape and urban realm design strategy for the Proposed Scheme aims to create attractive, consistent, functional and accessible places for people alongside the bus and cycle facilities. It aims to mitigate any adverse effects that the proposals may have on the streets, spaces, local areas and landscape through the use of appropriate design responses. In addition, opportunities have been sought to enhance the urban realm and landscape design where possible. In the context of the above, the Proposed Scheme is therefore compliant with the Your City Your Space – Dublin City Public Realm Strategy.

2.3.5.12 Finglas Strategy Summary of Key Recommendations 2021

The Finglas Strategy Summary of Key Recommendations 2021 (hereafter referred to as the Finglas Strategy) (DCC 2021b) is a non-statutory high-level study published in 2021. It provides an analysis of the existing environment in the Finglas area and sets out the context and rationale for recommendations that support brownfield consolidation and create a policy platform to encourage urban regeneration. The Finglas Strategy is a background paper that articulates planning policy options for Finglas to inform the Draft DCDP (DCC 2021a). The Finglas Strategy document sets out in Chapter 1 (Introduction) under the section 'Policy' that:

'the Strategy has not been subject to detailed assessment in compliance with EU Directives concerning Strategic Environmental Assessment (SEA), Habitats (Appropriate Assessment – AA), or Strategic Flood Risk Assessment (SFRA). Nor has the Strategy been subject to extensive public consultation.'



The Finglas Strategy includes the Proposed Scheme section of Finglas Road from St. Margaret's Road to Wellmount Road, and the majority of the Finglas Road from Wellmount Road to Ballyboggan Road section of the Proposed Scheme.

The Finglas Strategy outlines in Chapter 2 (Appraisal), under the heading 'Opportunities', that:

'Overall, it was found that the urban form and character of the Finglas area is fragmented, requiring significant interventions and investment in order to repair this. Despite the identified barriers, a number of opportunities exist to introduce improvements': (including inter alia): 'Proposed Luas Finglas and BusConnects projects'.

The recommendations for these areas are set out in Table 2.17.

Table 2.17: Finglas Strategy Summary of Key Recommendations

Theme	Key Recommendation	Proposed Scheme Response
Design Guidelines for Finglas Village	UD2: Actively explore the removal of the pedestrian bridge over the Finglas Road in consultation with key stakeholders, in order to improve pedestrian permeability and enhance the setting of St Canice's heritage sites.	It is noted that the Finglas Strategy is a 'non-statutory high level study' that has not been subject to extensive public consultation and includes recommendations and not policy objectives. The removal of the pedestrian bridge over the R135 Finglas Road was not deemed necessary in order to facilitate the Proposed Scheme. However, part of the intent of the recommendation is to improve pedestrian permeability within this specific area, and in line with the same, the Proposed Scheme will provide an at-grade pedestrian crossing south of the existing pedestrian bridge.

As highlighted, the Finglas Strategy is a non-statutory high level document that has not undergone extensive public consultation. Permeability across the R135 Finglas Road, providing enhanced access options to Finglas Village is an important aspect of the Finglas Strategy. The Proposed Scheme will deliver the infrastructure necessary to enhance public transport, walking and cycling networks within the immediate area of the Finglas Strategy. It will facilitate a modal shift towards public transport and active travel modes. The junctions of the Proposed Scheme have been designed to ensure a high level of comfort and priority for sustainable modes of transport (e.g. walking, cycling and public transport) by prioritising the space and time allocated to these modes within the operation of a junction. The Proposed Scheme does not seek to remove the pedestrian bridge from Church Street over R135 Finglas Road, however, it will provide an at-grade pedestrian crossing immediately south of the bridge.

2.4 The Benefits of the Proposed Scheme

The Proposed Scheme has been designed to facilitate improved efficiency of the transport network through the improvement of the infrastructure for active (walking and cycling) and public transport modes making them attractive alternatives to car-based journeys. Central to the design is the optimisation of roadway space with a focus on the movement of people rather than vehicles along the route and through the junctions. A typical double-deck bus takes up the same road space as three standard cars but typically carries 50 to 100 times the number of passengers per vehcile. On average, a typical double-deck bus carries approximately 60 to 70 passengers, making the bus typically 20 times more efficient in providing people movement capacity within the equivalent spatial area of three cars. These efficiency gains can provide a significant reduction in road network congestion where the equivalent car capacity would require 50 or more vehicles based on average occupancy levels. Consequently, by prioritising the movement of buses over cars, significantly more people can be transported along the limited road space available. Similarly, cyclists and pedestrians require significantly less roadway space than general traffic users to move safely and efficiently along the route. Making space for improved pedestrian infrastructure and segregated cycle tracks can significantly benefit these sustainable modes and encourage greater use of these modes.

The Proposed Scheme design involves the prioritisation of People Movement, focusing on maximising the throughput of sustainable modes (i.e. walking, cycling and bus modes). A quantitative people-movement assessment, as part of the transport impact assessment, facilitates a comparison of the Do Minimum and Do Something peak-hour scenarios for the forecast years (2028 and 2043). The benefits resulting from the 2028 AM



Peak Hour people-movement assessment shows that there is an increase of 22% in the number of people travelling by bus, an increase of 29% in the number of people walking or cycling, and a reduction of 39% in the number of people travelling by car along the route of the Proposed Scheme. This is summarised in Image 2.8.

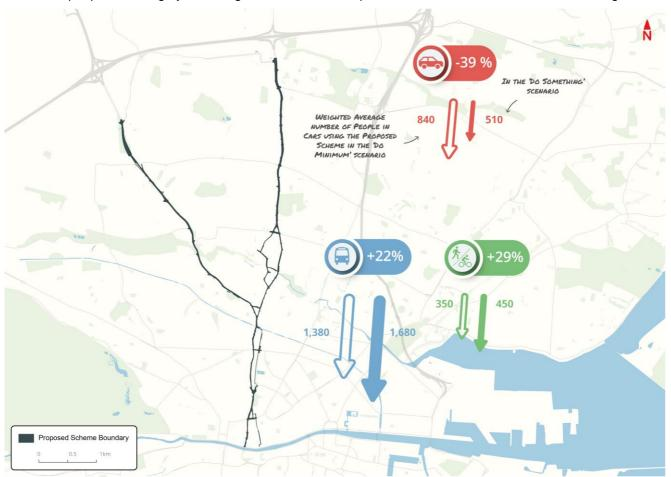


Image 2.8: People Movement by Mode During 2028 AM Peak Hour

The transport modelling also presents demand outputs for People Movement by bus in terms of passenger loadings along the corridor. The results indicate that the improvements in bus priority infrastructure with the Proposed Scheme in place show a substantial increase in bus patronage during the peak hours.

Image 2.9 presents the passenger loading profile comparing the Do Minimum and Do Something scenarios in the 2028 AM Peak Hour in the inbound direction for the Ballymun Section of the Proposed Scheme. It shows higher levels of bus passenger loadings along the Ballymun Section of the Proposed Scheme with a peak at the intersection with R108 Botanic Road / R135 Finglas Road (where the Finglas Section joins the Ballymun Section) where the volume of passengers reaches 3,900 passengers in the AM Peak hour, compared to approximately 3,300 in the Do Minimum scenario.

The increase in bus passengers remains at a high level along the Ballymun Section of the Proposed Scheme with approximately 300 to 600 additional users on most of the corridor, compared to the Do Minimum scenario.

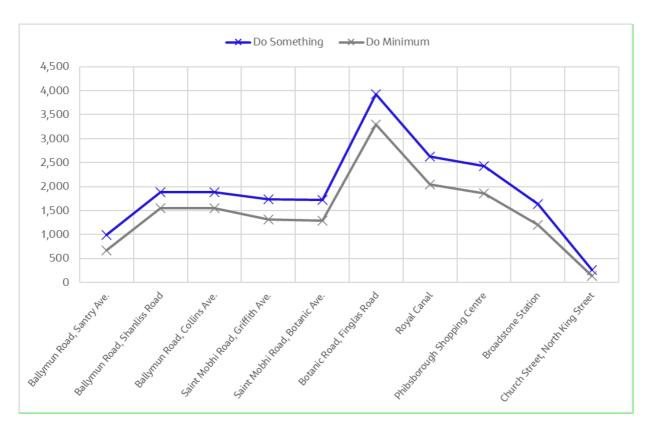


Image 2.9: 2028 AM Peak Hour Passenger Volume Along Proposed Scheme (Inbound Direction – Ballymun Section)

Image 2.10 presents the passenger loading profile comparing the Do Minimum and Do Something scenarios in the 2028 AM Peak Hour in the inbound direction for the Finglas Section. It shows higher levels of bus passenger loadings along the Finglas Section of the Proposed Scheme with a peak at the intersection with Old Finglas Road where the volume of passengers reaches 2,350 passengers in the AM Peak hour, compared to approximately 2,100 in the Do Minimum scenario.

The increase in bus passengers remains at a high level along the Finglas Section of the Proposed Scheme with approximately 100 to 250 additional users on the corridor, compared to the Do Minimum scenario.

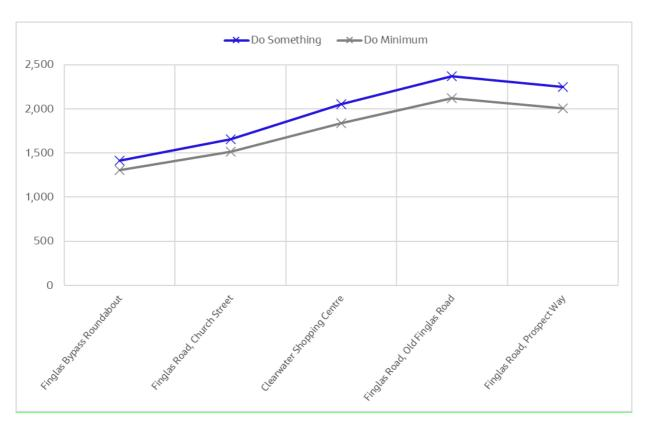


Image 2.10: 2028 AM Peak Hour Passenger Volume Along Proposed Scheme (Inbound Direction - Finglas Section)

A key objective of the Proposed Scheme is to enhance the potential for cycling along the route. Without the provision of cycling infrastructure, intended as part of the Proposed Scheme, there would continue to be an insufficient level of segregated provision for cyclists who currently, or in the future would be attracted to use the route of the Proposed Scheme. Currently within the existing extents of the Proposed Scheme there are segregated cycle tracks on approximately 60% of the route, outbound and inbound, respectively. This will increase to 100% in both directions (excluding the 0.8km section north of Mellowes Road in Finglas, where there is no proposed cycle route), with the majority (approximately 87%) being fully segregated and the remainder on quiet streets. In addition to this, the significant segregation and safety improvements to walking and cycling infrastructure that is a key feature of the Proposed Scheme will further maximise the movement of people travelling sustainably along the corridor. All of these changes combined will therefore cater for higher levels of future sustainable population and employment growth.

The Proposed Scheme will make significant improvements to pedestrian infrastructure through the provision of increased signal crossings, introduction of traffic calming measures, improved accessibility, increased pedestrian directness and increased footpath and crossing widths. The number of pedestrian signal crossings on main roads between junctions will increase from 18 to 44 in the Proposed Scheme. In addition, the pedestrian crossing facilities at 24 of the existing 36 junctions will be improved through the provision of additional crossings to enable more direct and convenient pedestrian movements. The scheme design has been developed with cognisance to the relevant accessibility guidance. It is anticipated that the overall quality of pedestrian infrastructure will improve as a result of the Proposed Scheme. This aligns with the overarching aim to provide enhanced walking infrastructure on the corridor. The improved walking and cycling measures that the Proposed Scheme will provide will enhance the potential to grow these modes into the future.

An assessment of transport impact arising from the delivery of the Proposed Scheme is presented in Chapter 6 (Traffic & Transport).

The Proposed Scheme will address sustainable mode transport infrastructure constraints while contributing to an overall integrated sustainable transport system as proposed in the GDA Transport Strategy (NTA 2016a). It will increase the effectiveness and attractiveness of bus services operating along the corridor and will result in more people benefiting from faster journey times and improved journey time reliability.



This in turn will facilitate the increase in the bus network capacity of services operating along the corridor and thereby further increase the attractiveness of public transport. In addition, the significant segregation and safety improvements to walking and cycling infrastructure that are a key feature of the Proposed Scheme will further maximise the movement of people travelling sustainably along the corridor and will therefore cater for higher levels of future sustainable population and employment growth. In the absence of the delivery of the Proposed Scheme, growth along this key corridor would continue to contribute to increased congestion and operational issues on the road network. The Proposed Scheme will deliver a reliable alternative to car-based travel that can support future sustainable growth and provide a positive contribution towards reducing carbon emissions.

In the absence of the Proposed Scheme, bus services will operate in a more congested environment, leading to higher journey times for bus and lower reliability which will lead to reduced levels of public transport use, making the bus system far less attractive and less resilient to higher levels of growth. The absence of walking and cycling measures that the Proposed Scheme will provide would significantly limit the potential to grow those modes into the future. In addition to the public transport benefits, the Proposed Scheme will also improve the existing streetscape / urban realm setting along the corridor. This will include the introduction of new and improved landscaping provisions along the corridor, and a complimentary planting regime and streetscape improvements at key locations will also enhance the character of the surrounding built environment along the corridor.

The Proposed Scheme and its objectives fit within the current planning frameworks that are described in Section 2.3. The Proposed Scheme will help deliver many of the objectives on an International, National, Regional and Local level.

Overall, the Proposed Scheme will make a significant contribution to the overall aims and objectives of BusConnects, the GDA Transport Strategy and allow the city to grow sustainably into the future, which would not be possible in the absence of the Proposed Scheme.



2.5 References

DCC (2012). Your City Your Space - Dublin City Public Realm Strategy

DCC (2016a). Dublin City Development Plan 2016 - 2022

DCC (2016b). Heart of Dublin - City Centre Public Realm Masterplan

DCC (2017a). Ballymun Local Area Plan 2017

DCC (2017b). Phibsborough Local Environmental Improvements Plan 2017 - 2022

DCC (2019). Dublin City Council Climate Change Action Plan 2019 - 2024

DCC (2021a). Draft Dublin City Development Plan 2022 - 2028

DCC (2021b). Finglas Strategy Summary of Key Recommendations

Department of Public Expenditure and Reform (2015). Capital Investment Plan

DoT (2021a). Statement of Strategy 2021 – 2023

DoT (2021b). Transport Trends 2020

DoT (2021c). National Investment Framework for Transport in Ireland

DoT (2022). National Sustainable Mobility Policy

DTTAS (2009a). Smarter Travel - A Sustainable Transport Future: A New Transport Policy for Ireland 2009 – 2020

DTTAS (2009b). National Cycling Policy Framework 2009 - 2020

DTTAS (2013). Design Manual for Urban Roads and Streets

DTTAS (2015). Our Transport Future – A Strategic Framework for Investment in Land Transport

EMRA (2019a). Regional Spatial Economic Strategy for the Eastern and Midland Region 2019 – 2031

EMRA (2019b). Dublin Metropolitan Area Strategic Plan

European Commission (2019). European Union Green Deal 2019

European Commission (2020). Sustainable and Smart Mobility Strategy 2020

FCC (2017). Fingal Development Plan 2017 - 2023

FCC (2019). Fingal County Council Climate Change Action Plan 2019 – 2024

FCC (2021). Draft Fingal Development Plan 2023 - 2029

Government of Ireland (2018a). Project Ireland 2040 - National Planning Framework

Government of Ireland (2018b). Project Ireland 2040 - The National Development Plan 2018 - 2027

Government of Ireland (2018c). Sustainable Development Goals National Implementation Plan 2018 - 2020



Government of Ireland (2020). Programme for Government - Our Shared Future 2020

Government of Ireland (2021a). National Development Plan 2021 – 2030

Government of Ireland (2021b). Climate Action Plan 2021

NTA (2011). National Cycle Manual

NTA (2013). Greater Dublin Area Cycle Network Plan

NTA (2015a). Core Bus Network Report

NTA (2015b). Permeability Best Practice Guide

NTA (2016a). Transport Strategy for the Greater Dublin Area 2016 – 2035

NTA (2016b). Strategic Environmental Assessment of the Transport Strategy for the Greater Dublin Area 2016 – 2035

NTA (2019a). Dublin Canal Cordon Report

NTA (2019b). Dublin Area Bus Network Redesign Revised Proposal (October 2019)

NTA (2019c). Integrated Implementation Plan 2019 – 2024

NTA (2020). Dublin Area Bus Network Map

NTA (2021a). Draft Transport Strategy for the Greater Dublin Area 2022 - 2042

NTA (2021b). Draft Greater Dublin Area Cycle Network Plan

Regional Planning Guidelines Office (2010). Regional Planning Guidelines for the Greater Dublin Area 2010 – 2022

RSA (2021). Road Safety Strategy 2021 - 2030

UN (2015). United Nations 2030 Agenda

Directives and Legislation

Climate Action and Low Carbon Development (Amendment) Act 2021

Council Directive 92/43/EEC of 21 May 1992 on the conservation of natural habitats and of wild fauna and flora

Number 15 of 2008 - Dublin Transport Authority Act 2008 (as amended)

Regulation (EU) 2021/1119 of the European Parliament and of the Council of 30 June 2021 establishing the framework for achieving climate neutrality and amending Regulations (EC) No 401/2009 and (EU) 2018/1999